Bylaw 19763

A Bylaw to amend Bylaw 12936, as amended, being the Griesbach Neighbourhood Area Structure Plan

WHEREAS pursuant to the authority granted to it by the <u>Municipal Government Act</u> on March 18, 2002 the Municipal Council of the City of Edmonton passed Bylaw 12936, being the Griesbach Neighbourhood Area Structure Plan; and

WHEREAS Council found it desirable to amend the Griesbach Neighbourhood Area Structure Plan through the passage of Bylaws 13192, 13565, 14234, 14531, 14631, 15337, 15314, 17228, 18372, and 19226; and

WHEREAS an application was received by Administration to amend the Griesbach Neighbourhood Area Structure Plan; and

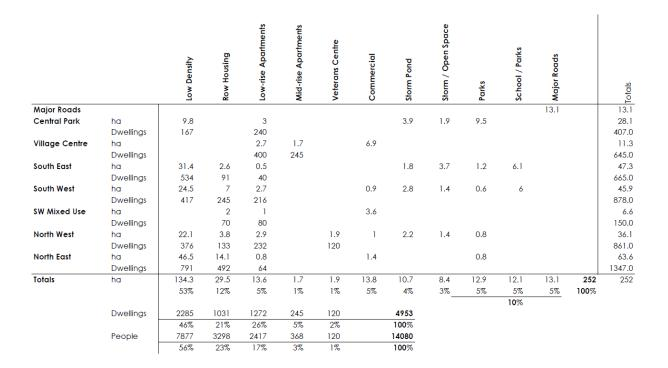
WHEREAS Council considers it desirable to amend the Griesbach Neighbourhood Area Structure Plan;

NOW THEREFORE after due compliance with the relevant provisions of the Municipal Government Act RSA 2000, ch. M-26, as amended, the Municipal Council of the City of Edmonton duly assembled enacts as follows:

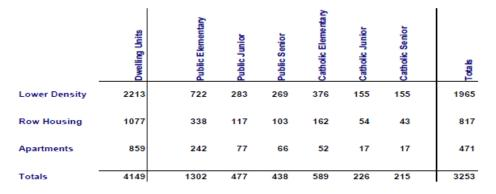
1. That Bylaw 12936, as amended, the Griesbach Neighbourhood Area Structure Plan is hereby amended by:

a) deleting the statistics in Section 9, "As amended by Bylaw 19226 Approved July
7, 2020" and replacing them with the following:

9. Statistics, Bylaw 19763



Griesbach: Student Generation



 b) deleting the map entitled "Bylaw 17228 Amendment to Griesbach Neighbourhood Area Structure Plan" and substituting therefore the map entitled "Bylaw 19763 Amendment to Griesbach Neighbourhood Area Structure Plan" attached hereto as Schedule "A" and forming part of this Bylaw;

- c) deleting the map entitled "Figure 4: Development Concept" and substituting therefore the map entitled "Figure 4: Development Concept", attached hereto as Schedule "B" and forming part of this Bylaw;
- adding the text at the end of the last sentence of the last paragraph in Section 5 The Plan, Medium density residential/High density residential;

"and in the Mixed-Use Centre."

e) adding the text after the first paragraph in Section 5 The Plan, Mixed-Use Centre, Location;

"Freestanding mid-rise apartment/medium Griesbach Zoning Analysis 2 density residential shall also be located immediately west of Admiral Girouard Street and south of Juchli Avenue to support a horizontal mixed-use development in the SW corner of the plan area."

 f) adding the text at the end of the third sentence of the first paragraph in Section 5 The Plan, Mixed-Use Centre, Built Form;

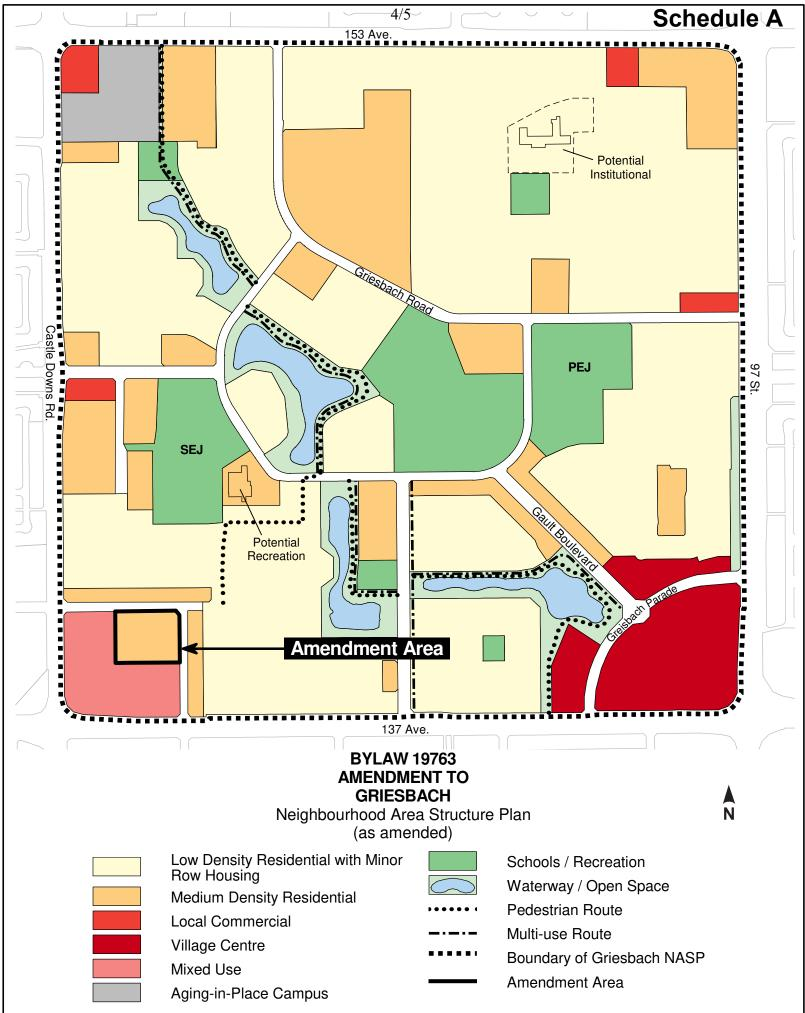
"as well as west of Admiral Girouard Street in the Southwest corner of the Plan area."

READ a first time this	day of	, A. D. 2021;
READ a second time this	day of	, A. D. 2021;
READ a third time this	day of	, A. D. 2021;
SIGNED and PASSED this	day of	, A. D. 2021.

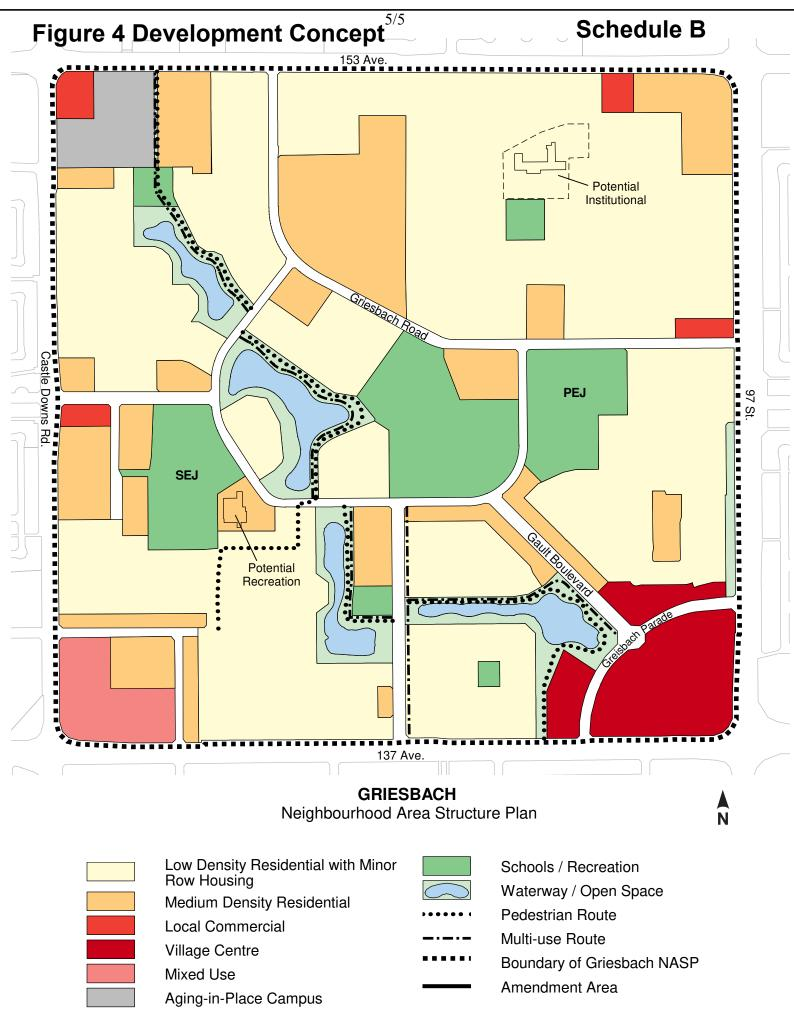
THE CITY OF EDMONTON

MAYOR

CITY CLERK



Note: Location of collector roads and configuration of stormwater management facilities are subject to minor revisions during subdivision and rezoning of the neighbourhood and may not be developed exactly as illustrated.



Note: Location of collector roads and configuration of stormwater management facilities are subject to minor revisions during subdivision and rezoning of the neighbourhood and may not be developed exactly as illustrated.