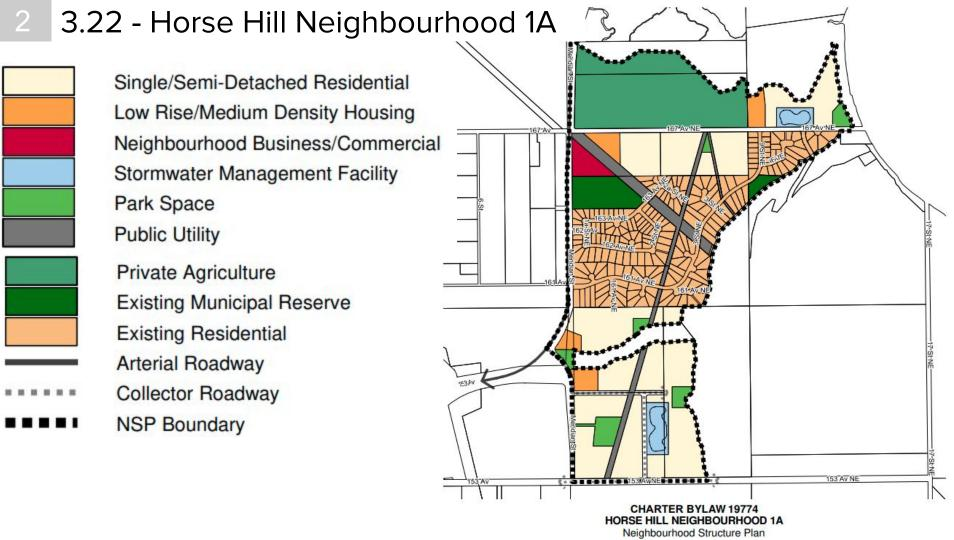
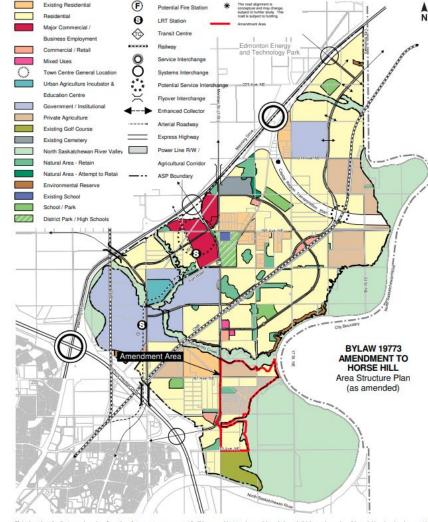
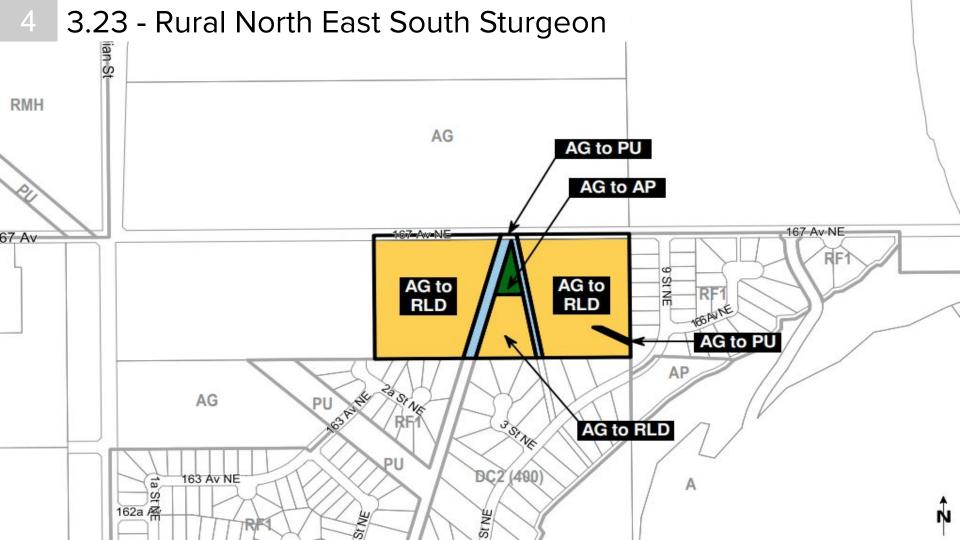


Note: Location of collector roads and configuration of stormwater management facilities are subject to minor revisions during subdivision and rezoning of the neighbourhood and may not be developed exactly as illustrated.

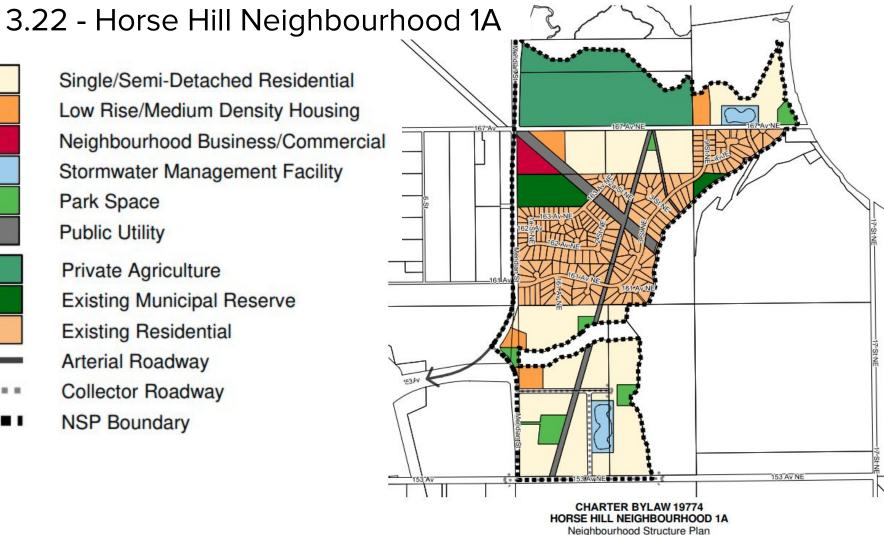




Note: Location of collector roads and configuration of stormwater management facilities are subject to minor revisions during subdivision and rezoning of the neighbourhood and may not be developed exactly as illustrated.







Single/Semi-Detached Residential Low Rise/Medium Density Housing Neighbourhood Business/Commercial Stormwater Management Facility Park Space Public Utility Private Agriculture

Existing Municipal Reserve

**Existing Residential** 

Arterial Roadway

Collector Roadway

**NSP Boundary** 

6

## 3.22 - Horse Hill Neighbourhood 1A

