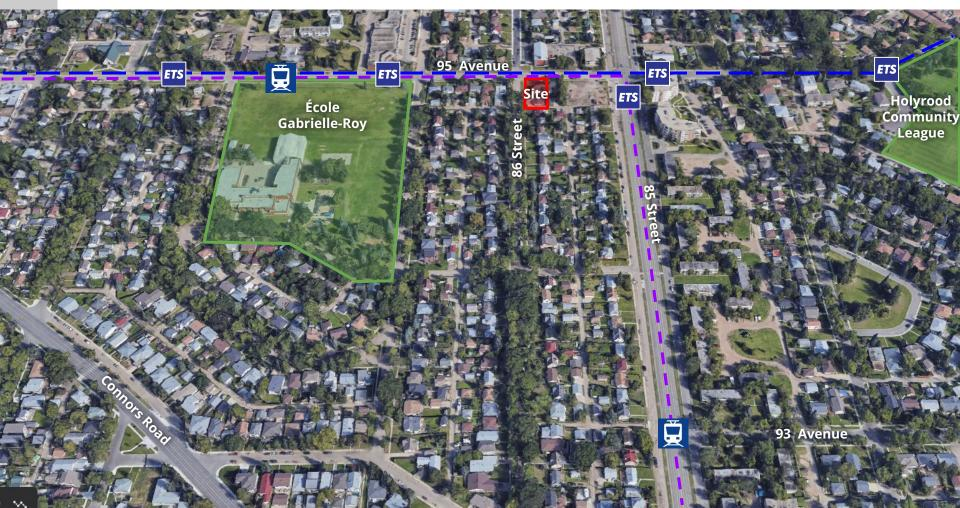


ITEM 3.11 CHARTER BYLAW 19926 STRATHEARN

DEVELOPMENT SERVICES JAN 25, 2022



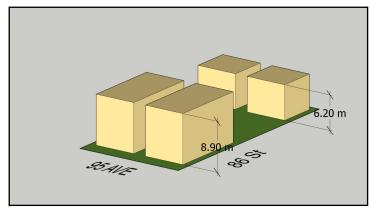




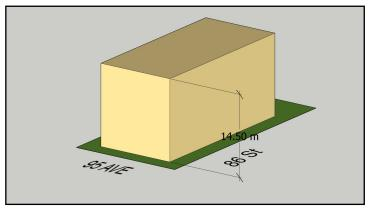




ZONING COMPARISON



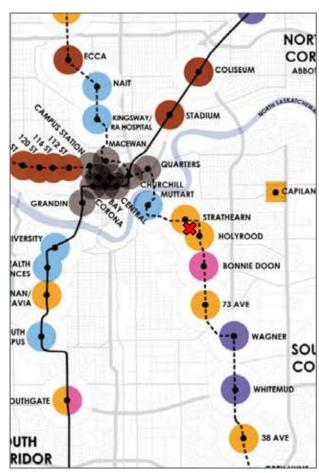
CURRENT RF1 + MNO



REGULATION	RF1 + MNO Current Zoning	RA7 Proposed Zone
Height	8.9 m	16.0 m (pitched roof)
Density (Dwellings)	Two (2) Principal Dwellings Two (2) Secondary Suites Two (2) Garden Suites	No maximum
Setbacks North (front) East (side) West (side) South (rear)	3.0 m 1.2 m 1.2 m 16.1 m	2.8 m 3.0 m 3.0 m 7.5 m

PROPOSED RA7







SITE VIEW

TOD GUIDELINES

THE CITY PLAN



ADMINISTRATION'S RECOMMENDATION: APPROVAL

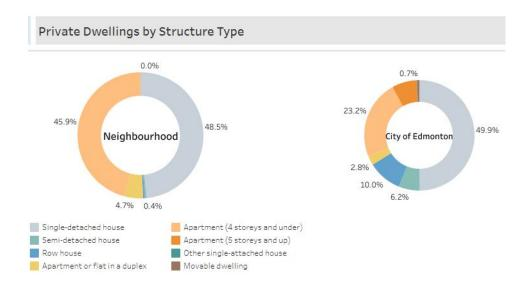
Edmonton



STRATHEARN

Population **2,710**Population Net Density **55.0 population/ha**

Dwelling Units 1,175
Dwellings Density: 24.1 units/ha



Source: 2016 Federal Census