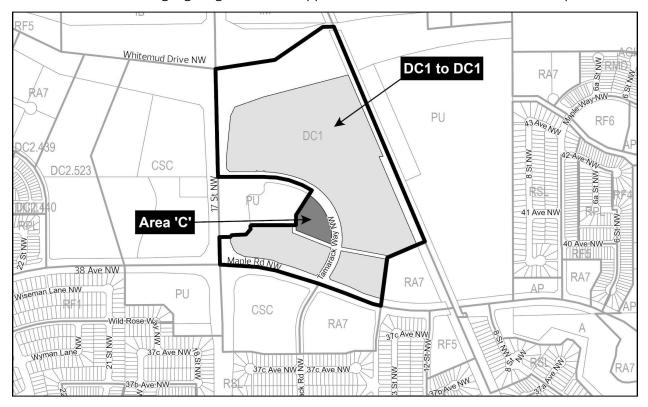
Administration Report



707, 721, 730, 781, 789, 801, 841 Tamarack Way NW, and 2341 Maple Road NW

To allow for additional signage regulations to support a mixed-use transit oriented development



Recommendation: That Charter Bylaw 20462 to amend the Zoning Bylaw from (DC1.19906) Direct Development Control Provision to (DC1) Direct Development Control Provision be **APPROVED**.

Administration **SUPPORTS** this application because it:

- Allows for enhanced signage for wayfinding within a mixed-use transit oriented development
- Generally conforms with the Tamarack Neighbourhood Structure Plan by promoting unique development opportunities
- Aligns with the objectives of The City Plan by supporting a strong identity and sense of place within the Meadows North district node

Application Summary

CHARTER BYLAW 20462 will amend the Zoning Bylaw, as it applies to the subject site, from (DC1.19906) Direct Development Control Provision to (DC1) Direct Development Control Provision to allow for larger and higher signs within Area 'C' of the site. The proposed change also takes the opportunity to add the Supportive Housing use class into the Provision. The proposed rezoning conforms with the Meadows Area Structure Plan, Tamarack Neighbourhood Structure Plan, and aligns with The City Plan.

This application was accepted on December 2, 2022, from Integrated Sign Solutions on behalf of RMS Group of Companies.

This proposal aligns with the goals and policies of The City Plan by enhancing wayfinding and supporting a strong identity and sense of place within a district node.

Community Insights

Based on the characteristics of this application, the file was brought forward to the public using the basic approach. This approach was selected because the application aligns with the applicable statutory plan, and no responses were received from the mailed notice of proposed land use changes.

The basic approach included the following techniques:

Mailed notice of proposed land use changes, December 21, 2022

- Number of recipients: 168
- Number of responses with concerns: 0

Webpage

edmonton.ca/tamarackplanningapplications

No formal feedback or position was received from the Fulton Meadows Community League, Meadows Community League Association, or Mill Woods Presidents' Council at the time this report was written.

Site and Surrounding Area

The subject site is approximately 17.5 ha in area, and is located east of 17 Street NW and north of Maple Road NW. This application proposes amendments to Area 'C', which is located in the central portion of the site. The Meadows Transit Centre and Park & Ride is adjacent to Area 'C' to the west, a large format shopping centre is to the east, and commercial/retail buildings are to the north and south.



Aerial view of application area

	EXISTING ZONING	CURRENT USE
SUBJECT SITE	(DC1) Direct Development Control Provision	Mixed-use development
CONTEXT		
North	• N/A	Whitemud Drive Transportation Utility Corridor
East	(PU) Public Utility Zone	 Fulton Marsh Constructed Wetland
South	(CSC) Shopping Centre Zone(RA7) Low Rise Apartment Zone	Commercial developmentLow rise apartment buildings
West	(PU) Public Utility Zone(CSC) Shopping Centre Zone	 Transit centre and park & ride Commercial development



View of the site looking north from the Tamarack Pathway



View of the site looking northwest from Tamarack Way NW



View of the site looking east from the Meadows Park & Ride

Planning Analysis

Land Use Compatibility

This application proposes an amendment to the signage regulations that apply to Area 'C' of this site. Within the current DC1, Area 'C' is intended to be a residential mixed-use node, with signage regulations that follow Schedule 59B of the Zoning Bylaw, which allow for small-scale signs that cannot extend higher than 75 cm above the floor of the second storey. This application proposes to allow for larger and higher signs that extend to the top of the sixth storey of the building. The proposal also permits signs to face

internal roadways, whereas the current DC1 does not. The size and location of the signs are illustrated in Appendix 2 of the proposed DC1 Provision.

The proposed signage is not pedestrian-scaled and is not typical of an apartment building; however, the overall site context of a mixed-use transit oriented development supports enhanced signage at this location. While the current regulations allow for illuminated signs, the proposed regulations only allow for non-illuminated signs, which mitigate impacts to the Fulton Marsh, and the residential area to southeast.

DC1 & DC1 Comparison Summary

	DC1.19906 Current	DC1 Proposed
Maximum area of a sign	3 m ²	4.6 m ² - 5.3 m ²
Maximum height of a sign	75 cm above the floor of the second storey	Top of the sixth storey
Facing internal roadways Not permitted		Permitted
Illuminated	Permitted	Not permitted

Under the current DC1, a development permit for the proposed signage was refused, and this decision was subsequently confirmed by the Subdivision and Development Appeal Board. The signage under consideration has been installed on the building without permits, and should this rezoning be approved, the owner will be required to apply for a development permit for the signs.

Plans in Effect

The City Plan identifies this site as being within the Meadows North district node. This proposal aligns with the goals of The City Plan by supporting a diverse mix of mid-rise housing and commercial centres adjacent to a transit centre, and by supporting a strong identity and sense of place through enhanced signage and wayfinding.

This application conforms with the Meadows Area Structure Plan, which designates the site as Mixed-Use. The proposed rezoning also aligns with the objectives of the Tamarack Neighbourhood Structure Plan, which designates the site as Transit Centre/Mixed-Use, and provides direction to promote unique development opportunities in order to facilitate the creation of a mixed residential/commercial transit-oriented neighbourhood.

Technical Review

Transportation

The access construction and modification of the existing signals were completed by a previously approved development permit application for this site.

Transit

The site is adjacent to Meadows Transit Centre. ETS currently operates crosstown, rapid, local and school special bus service out of the Meadows Transit Centre. Local bus service is also available south of the site on Tamarack Way near Maple Road.

Drainage

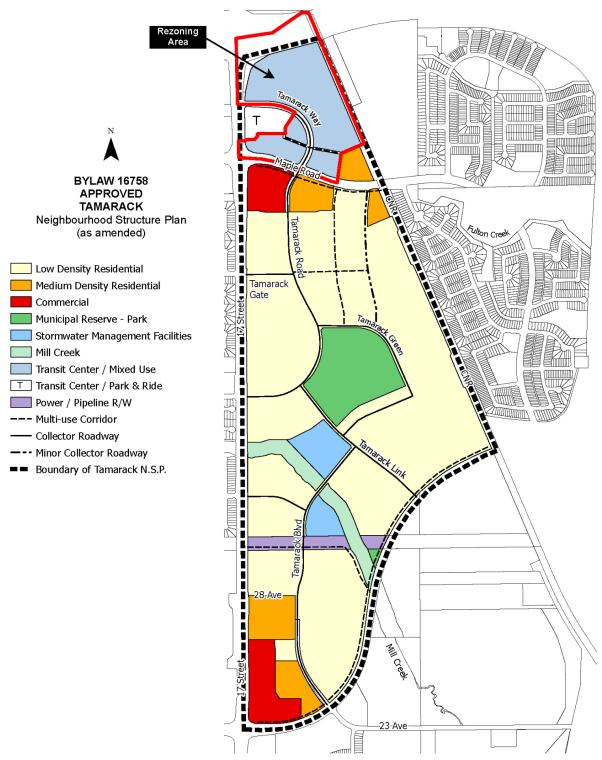
There are no drainage concerns with this application. The proposed zoning change, with the intent of amending the sign regulations that apply to Area 'C', will not impact the sewer system.

All other comments from affected City Departments and utility agencies have been addressed.

Appendices

- 1 Context Plan Map
- 2 DC1 Track Changes
- 3 Application Summary

Tamarack NSP Context Plan Map



Note: Location of collector roads and configuration of stormwater management facilities are subject to minor revisions during subdivision and rezoning of the neighbourhood and may not be developed exactly as illustrated.

Track Changes of Proposed DC1 Against Current DC1.19906

Black Font: Existing text in DC1.19906

Strikethrough: Proposed deletion from DC1

Underline: Proposed addition to DC1

SCHEDULE "B"

(DC1) DIRECT DEVELOPMENT CONTROL PROVISION

1. General Purpose

The purpose of this (DC1) Direct Development Control Provision is to facilitate the development of a pedestrian oriented and transit-supportive mixed use area that may accommodate a range of commercial, residential, and office uses.

2. Area of Application

This Provision shall apply to Lots 2-3, Block 13, Plan 1420502, Lots 3-5, Block 14, Plan 1420502, and Lots 6-8, Block 14, Plan 1923047, as shown on Schedule "A" attached to the Bylaw adopting this Provision and as identified on Appendix "1" attached.

3. Uses

3.1 Area A - Commercial / Retail / Office Node

- a. Automotive and Equipment Repair Shops
- b. Bars and Neighbourhood Pubs
- c. Breweries, Wineries, and Distilleries
- d. Business Support Services
- e. Cannabis Retail Sales
- f. Child Care Services
- g. Commercial Schools
- h. Convenience Retail Stores
- i. Creation and Production Establishments
- j. Drive-in Food Services
- k. Gas Bars
- 1. General Retail Stores

- m. Government Services
- n. Health Services
- o. Hotels
- p. Indoor Participant Recreation Services
- q. Liquor Stores
- r. Major Amusement Establishments
- s. Market
- t. Media Studios
- u. Minor Amusement Establishments
- v. Minor Service Stations
- w. Personal Service Shops
- x. Private Clubs
- y. Private Education Services
- z. Professional, Financial and Office Support Services
- aa. Public Libraries and Cultural Exhibits
- bb. Rapid Drive-through Vehicle Services
- cc. Recycling Depots
- dd. Residential Sales Centre
- ee. Restaurants
- ff. Special Event
- gg. Specialty Food Services
- hh. Spectator Entertainment Establishments
- ii. Urban Gardens
- jj. Veterinary Services
- kk. Fascia On-premises Signs
- ll. Freestanding On-premises Signs
- mm. Major Digital Signs
- nn. Minor Digital Off-premises Signs
- oo. Minor Digital On-premises Signs
- pp. Minor Digital On-premises Off-premises Signs
- qq. Projecting On-premises Signs

- rr. Roof On-premises Signs
- ss. Temporary On-premises Signs

3.2 Area B – Pedestrian Friendly Commercial Node

- a. Bars and Neighbourhood Pubs
- b. Breweries, Wineries, and Distilleries
- c. Business Support Services
- d. Cannabis Retail Sales
- e. Child Care Services
- f. Commercial Schools
- g. Convenience Retail Stores
- h. Drive-in Food Services
- i. General Retail Stores
- j. Government Services
- k. Health Services
- 1. Hotels
- m. Indoor Participant Recreation Services
- n. Liquor Stores
- o. Market
- p. Minor Amusement Establishments
- q. Personal Service Shops
- r. Professional, Financial and Office Support Services
- s. Public Libraries and Cultural Exhibits
- t. Residential Sales Centre
- u. Restaurants
- v. Special Event
- w. Specialty Food Services
- x. Urban Gardens
- y. Veterinary Services
- z. Fascia On-premises Signs
- aa. Freestanding On-premises Signs

- bb. Major Digital Signs
- cc. Minor Digital Off-premises Signs
- dd. Minor Digital On-premises Signs
- ee. Minor Digital On-premises Off-premises Signs
- ff. Projecting On-premises Signs
- gg. Temporary On-premises Signs

3.3 Area C – Residential Mixed Use Node

Commercial and Commercial-related Uses

- a. Child Care Services
- b. Convenience Retail Stores
- c. General Retail Stores
- d. Health Services
- e. Personal Service Shops
- f. Professional, Financial and Office Support Services
- g. Residential Sales Centre
- h. Restaurants
- i. Specialty Food Services
- j. Urban Gardens
- k. Fascia On-premises Signs
- 1. Freestanding On-premises Signs
- m. Projection Projecting On-premises Signs
- n. Temporary On-premises Signs

Residential and Residential-related Uses

- a. Live Work Unit
- b. Minor Home Based Business
- c. Multi-Unit Housing
- d. Supportive Housing

3.4 Area D – Medium Density Residential Node

- a. Live Work Unit
- b. Minor Home Based Business
- c. Multi-Unit Housing
- d. Supportive Housing
- e. Urban Gardens
- f. Fascia On-premises Signs

3.5 Area E – Mid-Rise Medium Density Node

- a. Multi-Unit Housing
- b. <u>Supportive Housing</u>

4. Development Objectives and Regulations

4.1 Site Planning and Building Design Objectives

- a. On-site development shall:
 - i. function as a walkable commercial centre with a pedestrian-friendly commercial node, accessible to users;
 - ii. relate to adjacent built forms, roadways, uses, functions and activities, with particular attention to adjacent public transit facilities;
 - iii. include outdoor nodes of character such as wayfinding signage, art work, bike racks, play areas seating, landscaped, and hard surfaced areas; and
 - iv. be phased to accommodate opportunities for future intensification as market conditions change.

4.2 General Development Regulations

- a. Development shall be in general accordance with the objectives and the attached appendices.
- b. At the Development Permit stage a generalized concept plan shall be submitted for all new building development or substantial redevelopment to illustrate how the proposed development will integrate with existing and future surrounding and on-site development. The concept plans shall show the location of existing and future buildings, parking areas, vehicular and pedestrian routes and amenity areas.

- c. A CPTED Assessment shall be completed to guide the design of public and private spaces and facilities, focusing on natural surveillance and access control.
- d. At the Development Permit stage a Universal Design Assessment shall be completed to ensure all public and private spaces and facilities are accessible to people of all ages and abilities.

4.3 Specific Development Regulations for Area A - Commercial / Retail / Office Node

- a. The maximum Floor Area Ratio shall be 0.3.
- b. Notwithstanding section 4.3(a), the maximum Floor Area Ratio may be increased to 1.0 with the submission of a Transportation Impact Assessment (TIA) to the satisfaction of the Development Officer, in consultation with Subdivision Planning and Coordination.
- c. The maximum Height shall be 20.0 m.
- d. The following regulations shall apply to Automotive and Equipment Repair Shops developments:
 - i. Service Bays for Automotive and Equipment Repair Shops shall not front onto Tamarack Way as identified in Appendix I.
 - ii. All activities and mechanical equipment associated with Automotive and Equipment Repair Shops shall be located within an enclosed building designed to service vehicles with a maximum weight of 3,500 kg (7,716 lbs.).
 - iii. Automotive and Equipment Repair Shops shall be designed as integral components of buildings accommodating other uses, rather than as standalone structures.
- e. The following regulations shall apply to Gas Bar developments:
 - i. Where Gas Bars are located adjacent to Tamarack Way, decorative landscaping shall be utilized to screen the development from the pedestrian environment.
- f. Signs shall comply with the regulations in Schedule 59 D, as amended.

4.4 Specific Development Regulations for Area B Pedestrian-Oriented Commercial Node

- a. Buildings shall be clustered to create a defined edge along Maple Road as to minimize the open spaces between buildings.
- b. The maximum Floor Area Ratio shall be 0.3.

- c. Notwithstanding section 4.4(b), the maximum Floor Area Ratio may be increased to 1.0 with the submission of a Transportation Impact Assessment (TIA) to the satisfaction of the Development Officer, in consultation with Subdivision Planning and Coordination.
- d. The maximum Floor Area of any individual business premises adjacent to Tamarack Way shall not exceed 500m2.
- e. The maximum Floor Area for Liquor Stores shall not exceed 275m2.
- f. The maximum Height shall not exceed 14.0 m.
- g. Notwithstanding section 4.4(e), the maximum Height for Hotels shall not exceed 18.0m.
- h. Bars and Neighborhood Pubs shall be limited to a maximum of 100 occupants and 120 m2 of Public Space.
- i. Restaurants shall be limited to a maximum of 200 occupants and 275 m2 of Public Space.
- j. Specialty Food Services shall be limited to a maximum of 200 occupants and 275 m2 of Public Space.
- k. Notwithstanding Section 70(1), Cannabis Retail Sales in Area B shall be permitted within 200 m of another Cannabis Retail Sales, provided that:
 - i. The Cannabis Retail Sales are located on separate Sites, and
 - ii. At least one Cannabis Retail Sales is located on a Site greater than 3.0 ha in size.
- 1. Buildings shall be designed and oriented to incorporate active frontage along Tamarack Way, in the following manner:
 - i. buildings shall be built to the front property lines. The Development Officer may allow building Setbacks up to 4.5 m to accommodate Landscaping that contributes to the pedestrian-oriented shopping character of the area.
 - ii. a minimum of 50% of the ground floor fronting Tamarack Way, shown in Appendix I, shall have exterior glazing between 0.6 m and 2.5 m in height;
 - iii. horizontal breaks of uninterrupted Façade shall not exceed 12.0 m in length;
 - iv. on Corner Lots the Façade treatment shall wrap around the side of the building to provide a consistent profile facing both roadways. This includes private and public roadways.
 - v. vehicle parking shall be located at the side or rear of the building where possible.
 - vi. drive-through service windows shall be oriented away from Tamarack Way and wherever possible, at the rear of the building;

m. Signs shall comply with the regulations in Schedule 59 E, as amended.

4.5 Specific Development Regulations for Area C Residential Mixed Use Node

- a. The maximum density shall be 224 Dwellings/ha.
- b. The maximum Floor Area Ratio shall be 3.0
- c. The maximum Height shall be 45.0 m.
- d. The minimum Front Setback shall be 3.0 m
- e. The minimum Rear Setback shall be 7.0 m
- f. The minimum Side Setback shall be 1.0 m for each Storey or partial Storey, up to 7.5 m, except that at least 2.0 m shall be provided in all cases.
- g. Restaurants shall be limited to a maximum of 200 occupants and 275 m2 of Public Space.
- h. Specialty Food Services shall be limited to a maximum of 200 occupants and 275 m2 of Public Space.
- i. Ground oriented units or enhanced landscaping shall be provided along Tamarack Way and the Pedestrian Link as shown in Appendix 1. Enhanced landscaping shall require the number of trees and shrubs to exceed the minimum landscaping requirements by 15%.
- j. Multi-Unit Housing shall only be accommodated:
 - i. in free standing residential buildings with or without ground floor commercial Uses and which may have Multi-Unit Housing at the base; or
 - ii. as part of a comprehensively developed project where buildings are attached and can vary from predominantly residential to mixed-use.
- k. In mixed-use buildings, the residential entrances shall be designed separate from non-residential Uses and address the street in a prominent manner.
- Ground level residential developments shall provide separate, individual access at ground level and feature identifiable doorways, landscaped terraces, pedestrian lighting, and patios. They shall ensure adequate privacy through the provision of Privacy Screening and at least a 0.75m grade separation above the adjacent City sidewalk.
- m. The maximum Floor Area of any individual business premises shall not exceed 465 m2.
- n. Non-Residential Uses, excluding signs shall not be developed in a free standing structure.

- o. The top two Storeys of a building over 11 mm Height shall be articulated differently than lower Storeys through the use of distinct materials, Setbacks, Stepbacks, trusses or other architectural features.
- p. The minimum separation distance between Towers shall be 30 m.
- q. The portion of the building that is greater than 20 m in Height is limited to a maximum Floor Plate of 1250 m2.
- r. Signs shall comply with the regulations in Schedule 59 B, as amended-<u>, except that:</u>
 - i. Three non-illuminated Fascia On-premises Signs shall be allowed as per Appendix 2.

4.6 Specific Development Regulations for Area D Medium Density Residential Node

- a. This area shall be developed in accordance with the regulations of the RA7 Zone.
- b. Buildings shall be oriented towards Tamarack Way.
- c. Signs shall comply with the regulations in Schedule 59C, as amended

4.7 Specific Development Regulations for Area E Mid-Rise Medium Density Node

- a. The maximum density shall be 125 Dwellings/ha.
- b. The maximum Floor Area Ratio shall be 2.5.
- c. The maximum Height shall be 23.0 m, except that:
 - i. Accessory buildings shall have a maximum height of 8.0 m.
- d. The minimum West Setback shall be 6.0 m.
- e. The minimum North and South Setback shall be 1.0 m for each Storey or partial Storey, to a maximum of 4.5 m, except that at least 2.0 m shall be provided in all cases.
- f. The minimum East Setback shall be 6.0 m.
- g. A minimum Amenity Area of 7.5 m2 per Dwelling shall be provided.
- h. At-grade residential development shall provide more than one building entrance for residents and shall feature identifiable entrances for visitors.
- i. Building massing shall be minimized by building orientation, window placement, articulation, entryway features, and landscaping that provides colour throughout the year.

- j. The landscaped berm shall be counted toward the East Setback Landscaping requirement.
- k. Pedestrian Connections that are developed through surface parking areas shall be designed as enhanced parking islands with walkways and shall include landscaped islands with raised curbs and a 1.5 m hardsurfaced sidewalk, and shall be designed to be continuous in level, colour and materiality in order to promote pedestrian priority for people of all ages and abilities.
- 1. Pedestrian Connections shall be provided between Amenity Areas, building entrances and parking areas, and to the commercial lands to the west. All shall be designed to be continuous in level, colour, and materiality in order to promote pedestrian priority for people of all ages and abilities.
- m. The minimum Setback for Accessory buildings shall be the same as the Setback for principal buildings.
- n. Accessory buildings shall be limited to shared community recreation facilities for residents only.
- o. Signs shall comply with regulations in Schedule 59B, as amended.

4.8 Site Design Regulations

- a. Buildings shall generally, to the satisfaction of the Development Officer, be oriented to:
 - i. frame (or be located at) the corners of intersections of private internal roadways;
 - ii. frame major vehicular and pedestrian entry/exit points to and from the Site without impeding vehicular and pedestrian movement sight lines; and
 - iii. permit views into the Site along the axis of roadways and walkways intersecting Tamarack Way.
- b. Along the private internal roadways, the spaces between freestanding structures shall be improved to include:
 - i. landscaped pedestrian connections;
 - ii. small pockets of landscaped parking areas;
 - iii. public seating areas; and
 - iv. landscaped open spaces.

4.9 **Building Design Regulations**

a. Buildings shall use a variety of architectural elements and treatments, materials and colours to break up the massing, and no walls that face a public street, private internal roadways or connecting pedestrian walkway shall have a blank uninterrupted length exceeding 12.0 m. The massing of building walls may be reduced through the use of architectural elements such as columns, ribs, pilasters or piers, changes in plane, changes in building finishes, materials and textures, or other features that create an identifiable pattern and pedestrian scaled architecture, such as shown in Figure 1.

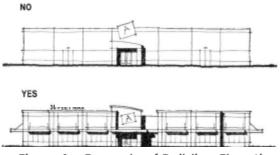


Figure 1 – Example of Building Elevation

- b. Building materials shall be sustainable, durable, high quality and appropriate for the development.
- c. All buildings shall be designed and finished to generally conform to a consistent architectural theme using similar architectural design elements, materials and colours. A consistent theme shall be developed and complemented through the design of lighting, sidewalk pattern, street furniture and Landscaping.
- d. Buildings shall provide active frontages wherever possible, and shall be designed to include a clearly identifiable primary entrance through the use of recesses, projections, canopies, porticos, overhangs, arcades, peaked roof forms, arches, outdoor patios, display windows, planters, walls, or other similar design elements (see example, Figure 2).



Figure 2 - Example of Commercial Retail Unit Active Frontage

e. All mechanical equipment, including roof mechanical units, shall be concealed by screening in a manner compatible with the architectural character of the building or concealed by incorporating it within the building.

4.10 Access, Circulation and Parking

- a. Private internal roadways shall be established to accommodate the peak traffic volumes for the Site to the satisfaction of Subdivision Planning and Coordination.
- b. Pedestrian Connections in Areas A and B shall be established through the utilization of Landscaping, pedestrian-level lighting, signage systems, and a minimum 1.5 m hard-surfaced sidewalk to reduce pedestrian conflict and create a pedestrian-friendly design. Where vehicular access is also provided in these locations, the Pedestrian Connection shall be required on both sides of private internal roadways. Where developed through surface parking areas, Pedestrian Connections shall be designed as enhanced parking islands with walkways and shall include landscaped islands with raised curbs and a 1.5 m hard-surfaced sidewalk. Remedial treatment such as raised pedestrian crossings, landscaping, forecourts and landings, special paving, light and bollards shall be provided at significant points of pedestrian and vehicular interaction.
- c. Sidewalks in Areas A and B shall be provided in the front of large format buildings at a minimum of 3.0 m in width, the fronts of freestanding Commercial buildings at a minimum of 2.0 m in width.
- d. Interior access roads and walkways shall promote contiguous and logical patterns of safe pedestrian and vehicular movement through the Site and between the Site and surrounding development and Uses.
- e. Parking areas shall:
 - i. facilitate safe and convenient pedestrian movement;
 - ii. be appropriately landscaped to soften their appearance and add visual interest; and
 - iii. be dispersed and segmented.
- f. Vehicular and bicycle parking shall be located to the satisfaction of the Development Officer and Subdivision Planning and Coordination.
- g. Parking areas shall be dispersed and segmented by means of on-site private roads, drive aisles, pedestrian corridors and/or landscaped islands.
- h. No parking, loading, storage, trash collection, outdoor service or display area shall be permitted within a required Setback. Surface Parking, loading, storage and trash collection areas shall be located to the rear or sides of buildings, generally to the interior of blocks where possible, and shall be screened from view from any adjacent Sites, public or private roadways, and designed to ensure vehicles do not encroach or back onto public or private road right-of-way.

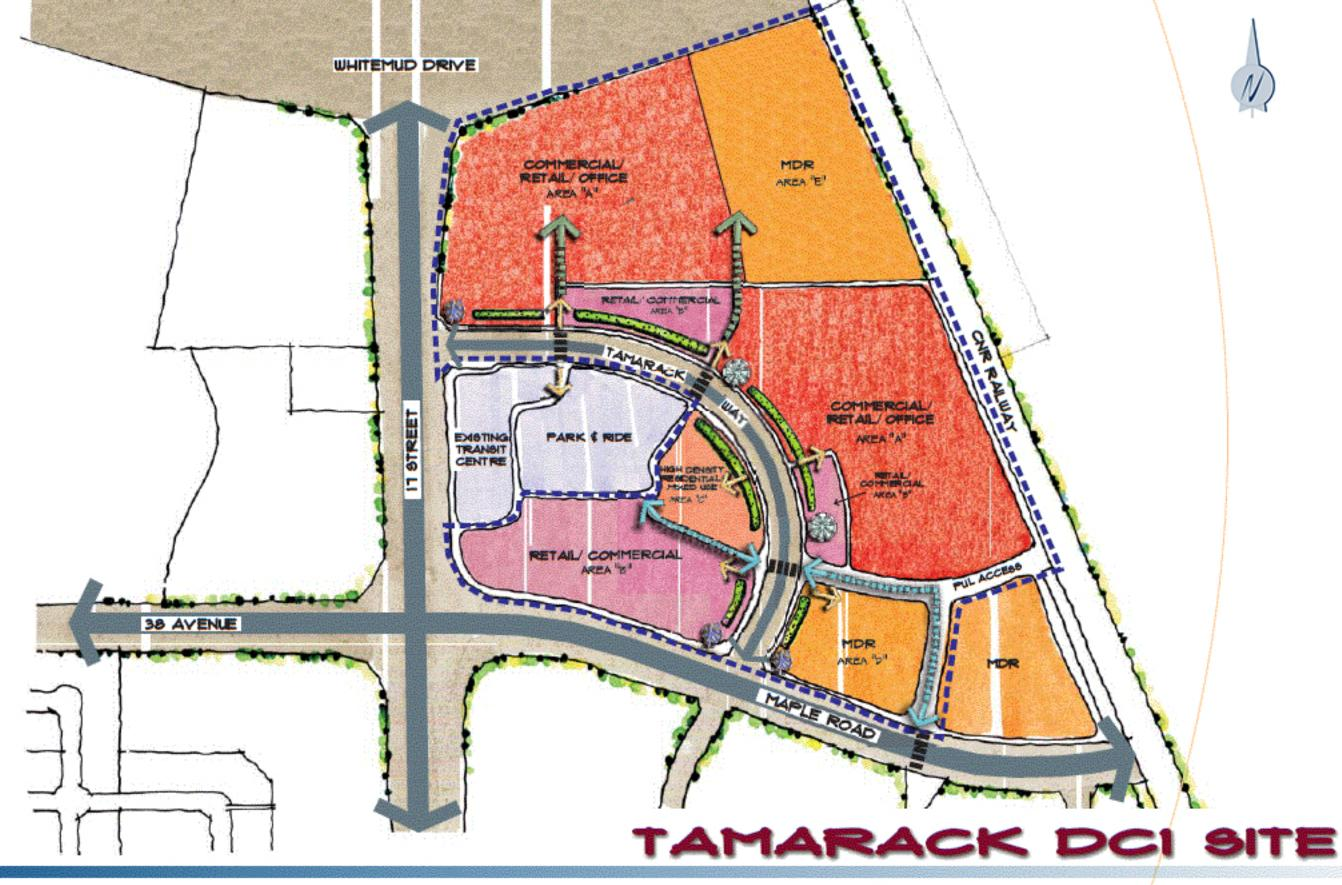
- i. Notwithstanding 4.10 (h.), in Areas C and D parking, loading and trash collection may project into a required Side or Rear Setback, except Setbacks adjacent to public roadways, a minimum Setback of 2.5 m shall be maintained.
- j. Notwithstanding 4.10 (h), in Area E, parking, loading and trash collection may project into a required Setback.
- k. Any on-street parking on the private roadways shall be located and designed such that it does not interfere with the operations of the private roadway intersections with Tamarack Way, 17 Street and Maple Road to the satisfaction of the Development Officer in consultation with Subdivision Planning and Coordination.

4.11 Landscaping and Amenities

- a. A detailed landscape plan, prepared by a Landscape Architect registered with the Alberta Association of Landscape Architects, for each building development shall be submitted as part of a development permit application for the review and approval by the Development Officer. This plan shall clearly illustrate Landscaping internal to the Site, pedestrian connections, and the design of lighting, street furniture, and sidewalks.
- b. Landscaping at Site entrances shall include the use of ornamental plant material, shrubs and planting beds and surface treatments to further enhance the appearance of the entrance.
- c. Landscaping shall be required along internal roads to enhance the internal streetscape and pedestrian environment.
- d. Where Commercial and Residential Uses Abut pedestrian link (as shown in Appendix 1) fencing shall be limited to a maximum height of 1.2m and logical breaks shall be made to allow for pedestrian access.
- e. A landscaped berm shall be provided adjacent to the CN rail right-of-way.
- f. Notwithstanding Section 55 of the Zoning Bylaw, landscaping requirements shall exceed the minimum requirements for the number of trees and shrubs required by 15% in Areas A, B, and C.
- g. Amenity Area / Plaza areas are intended to provide a visual terminus and enhance the pedestrian realm along Tamarack Way. Design features within these amenity areas shall include hard and soft landscaping elements, seating areas and / or a visual landmark such as a hardscaped plaza, clock tower, water feature or other identifiable feature to facilitate social interaction amongst users and create a "sense of place".

4.12 Environmental Site Assessment

a. The Development Officer shall require the submission of an Environmental Site Assessment (ESA) report prepared by a qualified environmental consultant, to the satisfaction of the Development Officer, in consultation with Planning Coordination which demonstrates that the Sites are suitable for the full range of allowable Uses.





COMMERCIALI RETAILI OFFICE



RETAIL/ COMMERCIAL



HIGH DENSITY RESIDENTIAL MIXED USE



MULTI-FAMILY (MDR)



EXISTING TRANSIT CENTRE! PARK € RIDE



ACTIVE FRONTAGE OR ENHANCED LANSCAPING



PEDESTRIAN LINK



MPORTANT PEDESTRIAN CROSSING

SITE BOUNDARY



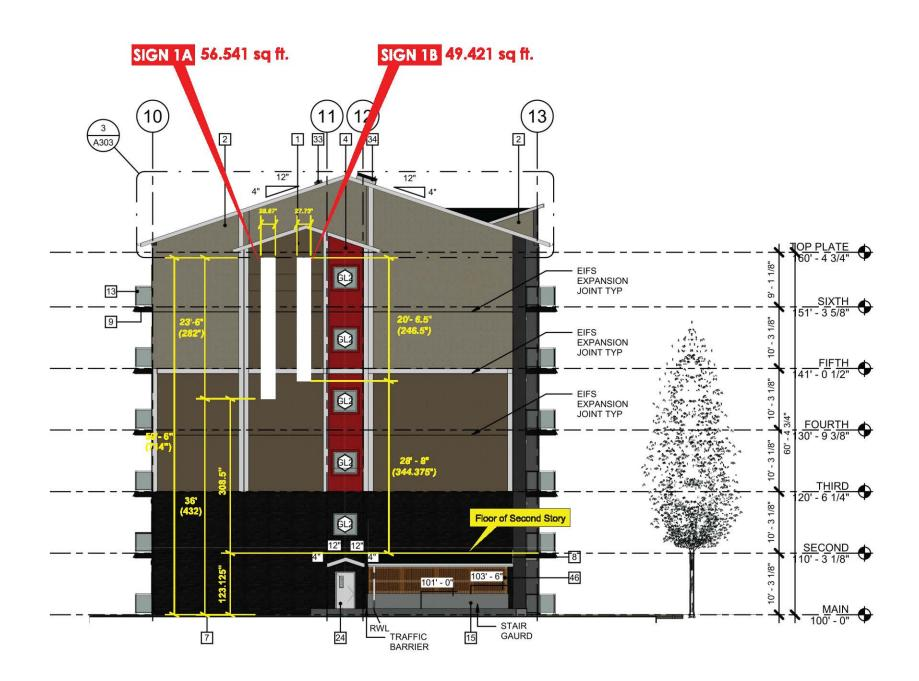
POTENTIAL PRIVATE

INTERNAL ROADWAY

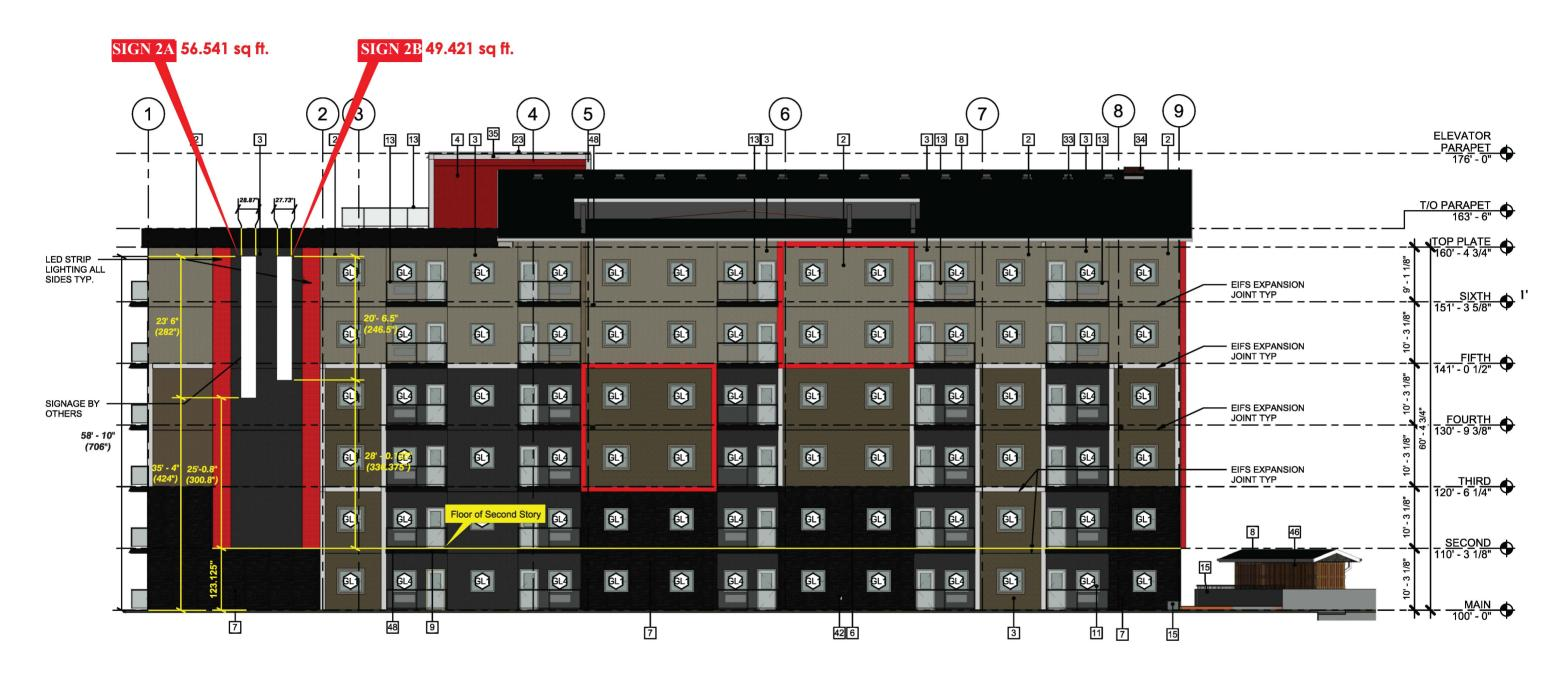


Appendix I: Concept Plan

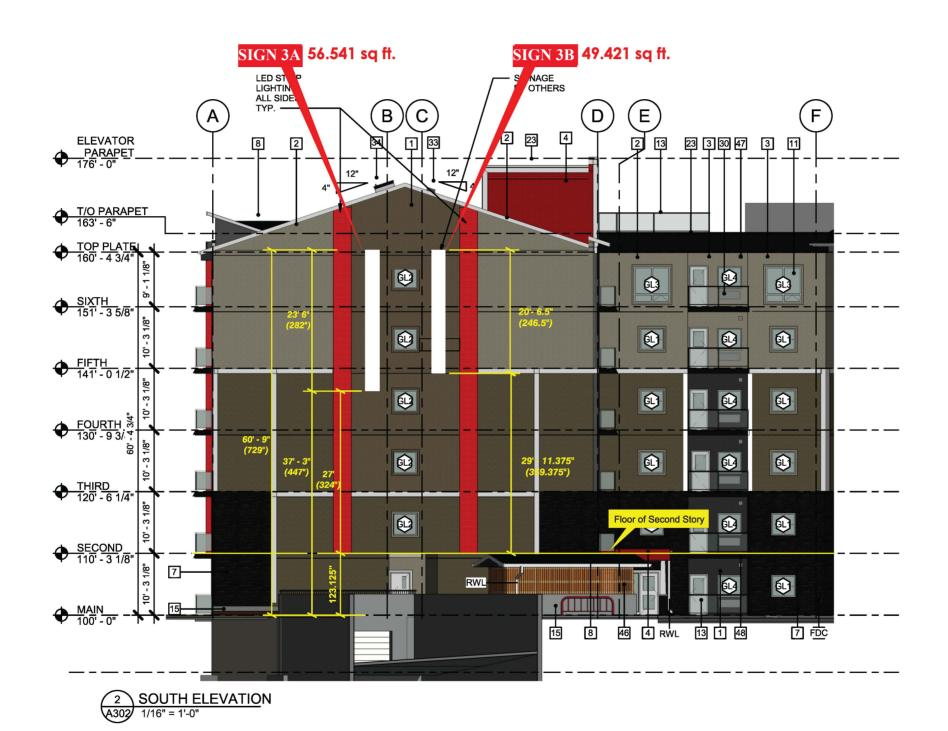
Appendix 2: Sign Regulations for Area 'C'







3 WEST ELEVATION A201 1/16" = 1'-0"



Application Summary

Information

Application Type:	Rezoning
Charter Bylaw:	20462
Location:	North of Maple Road NW and east of 17 Street NW
Addresses:	707, 721, 730, 781, 789, 801, and 841 Tamarack Way NW, and 2341 Maple Road NW
Legal Descriptions:	Lots 2-3, Block 13, Plan 1420502; Lots 3-5, Block 14, Plan 1420502; and Lots 6-8, Block 14, Plan 1923047
Site Area:	17.5 ha
Neighbourhood:	Tamarack
Ward:	Sspomitapi
Notified Community Organizations:	Fulton Meadows Community League The Meadows Community League Association Mill Woods Presidents' Council
Applicant:	Gary Perry, Integrated Sign Solutions

Planning Framework

Current Zone:	(DC1.19906) Direct Development Control Provision
Proposed Zone: (DC1) Direct Development Control Provision	
Plans in Effect:	The Meadows Area Structure Plan
	Tamarack Neighbourhood Structure Plan
Historic Status:	None

Written By: Andrea Wadsworth

Approved By: Tim Ford

Branch: Development Services
Section: Planning Coordination