Bylaw 20481

A Bylaw to amend Bylaw 14079, as amended, being the Ebbers Neighbourhood Area Structure Plan

WHEREAS pursuant to the authority granted to it by the <u>Municipal Government Act</u>, on February 27, 2006 the Municipal Council of the City of Edmonton passed Bylaw 14079, the Ebbers Neighbourhood Area Structure Plan;

WHEREAS Council found it desirable to amend the Ebbers Neighbourhood Area Structure Plan through the passage of Bylaws 16835, 17810, 18506 and Bylaw 20303;

WHEREAS an application was received by City Planning to amend the Ebbers Neighbourhood Area Structure Plan;

WHEREAS Council considers it desirable to amend the Ebbers Neighbourhood Area Structure Plan; and

NOW THEREFORE after due compliance with the relevant provisions of the Municipal Government Act RSA 2000, ch. M-26, as amended, the Municipal Council of the City of Edmonton duly assembled enacts as follows:

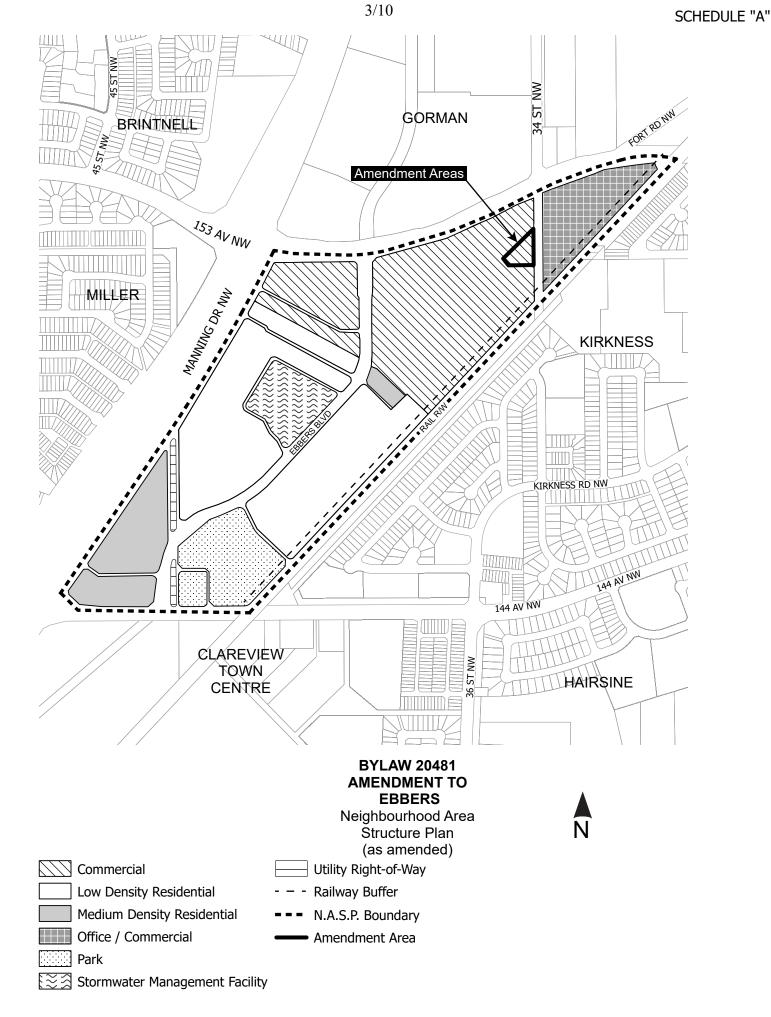
- 1. That Bylaw 14079, as amended, the Ebbers Neighbourhood Area Structure Plan is hereby amended by:
 - a. deleting the third paragraph in Section "3.5 Utility Right-of-Ways";
 - b. deleting the Map entitled "Bylaw 20303 Ebbers Neighbourhood Area Structure Plan (as amended)" and replacing it with "Bylaw 20481 Amendment to Ebbers Neighbourhood Area Structure Plan (as amended)", attached hereto as Schedule "A" and forming part of this Bylaw;
 - c. deleting the Map entitled "Figure 5.0 Development Concept" and replacing it with "Figure 5.0 Development Concept", attached hereto as Schedule "B" and forming part of this Bylaw;
 - d. deleting the Map entitled "Figure 6.0 Circulation System" and replacing it with "Figure 6.0 Circulation System", attached hereto as Schedule "C" and forming part of this Bylaw;
 - e. deleting the Map entitled "Figure 7.0 Water Network" and replacing it with "Figure 7.0 Water Network", attached hereto as Schedule "D" and forming part of this Bylaw;
 - f. deleting the Map entitled "Figure 8.0 Sanitary Sewer" and and replacing it with "Figure 8.0

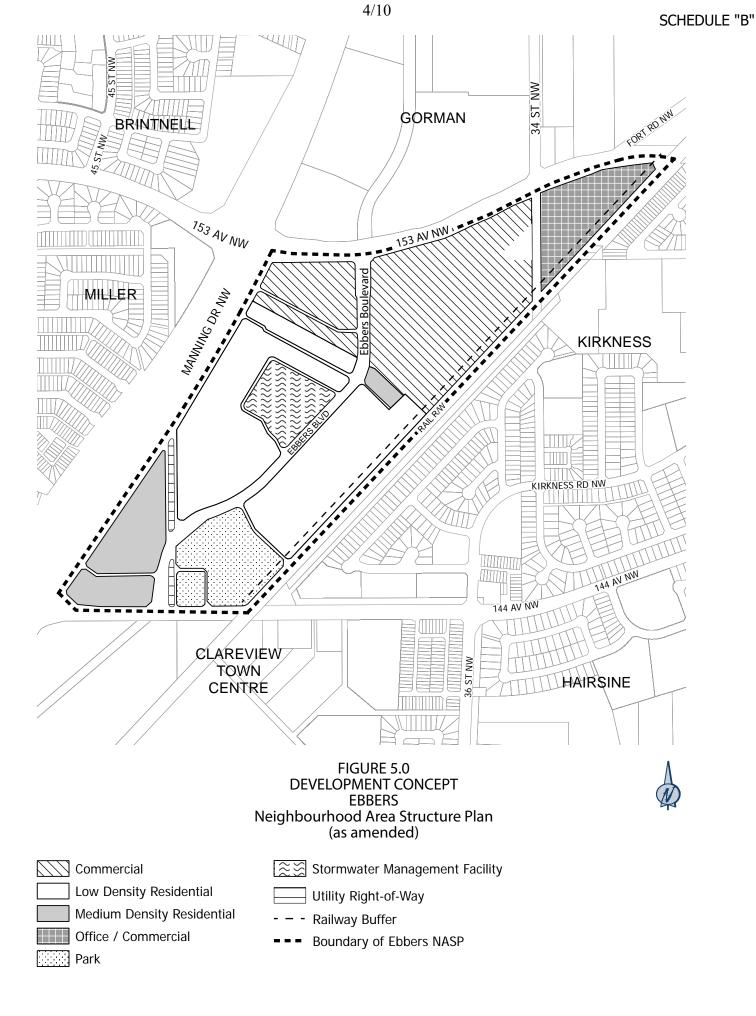
Sanitary Sewer", attached hereto as Schedule "E" and forming part of this Bylaw;

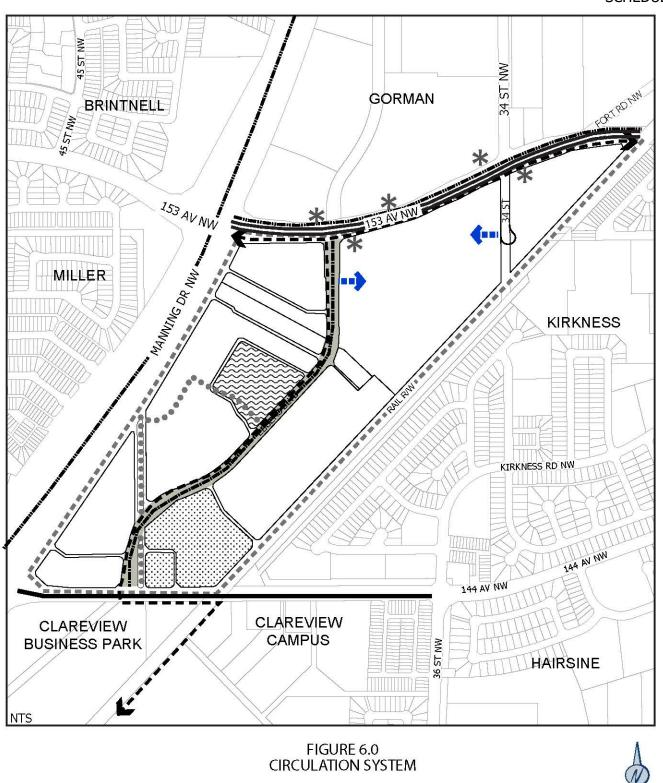
- g. deleting the Map entitled "Figure 9.0 Storm Sewer" and replacing it with "Figure 9.0 Storm Sewer", attached hereto as Schedule "F" and forming part of this Bylaw;
- h. deleting the Map entitled "Figure 10.0 Development Staging" and replacing it with "Figure 10.0 Development Staging", attached hereto as Schedule "G" and forming part of this Bylaw; and
- i. deleting the Table entitled "Ebbers Neighbourhood Area Structure Plan Land Use and Populations Statistics - Bylaw 17810" and replacing it with "Ebbers Neighbourhood Area Structure Plan Land Use and Populations Statistics - Bylaw 20481", attached hereto as Schedule "H" and forming part of this Bylaw.

READ a first time this	day of	, A.D. 2023;
READ a second time this	day of	, A.D. 2023;
READ a third time this	day of	, A.D. 2023;
SIGNED and PASSED this	day of	, A.D. 2023.
	THE CITY OF EDM	ONTON
	MAYOR	

CITY CLERK







Existing Arterial - 4 lane
Existing Major Collector
Proposed Major Collector
Existing Bus Route
Future Bus Route
Proposed Access

- - Multi-Use Trail Connector

••••• Pedestrian Linkages

Park

≳≶ Stormwater Management Pond

* Existing Transit Stop

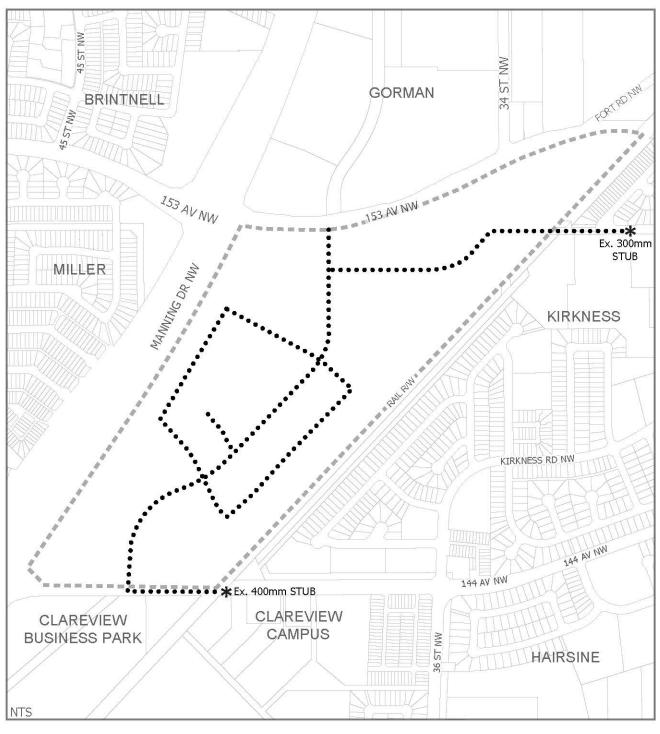


FIGURE 7.0 WATER NETWORK



•••• Water Network Looping

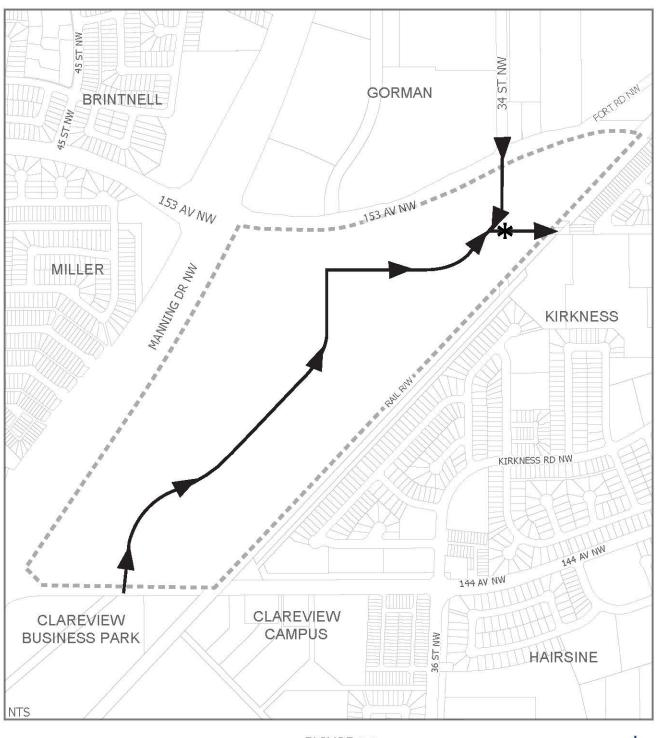


FIGURE 8.0 SANITARY SEWER



→ Sanitary Trunk

* Tie In Location

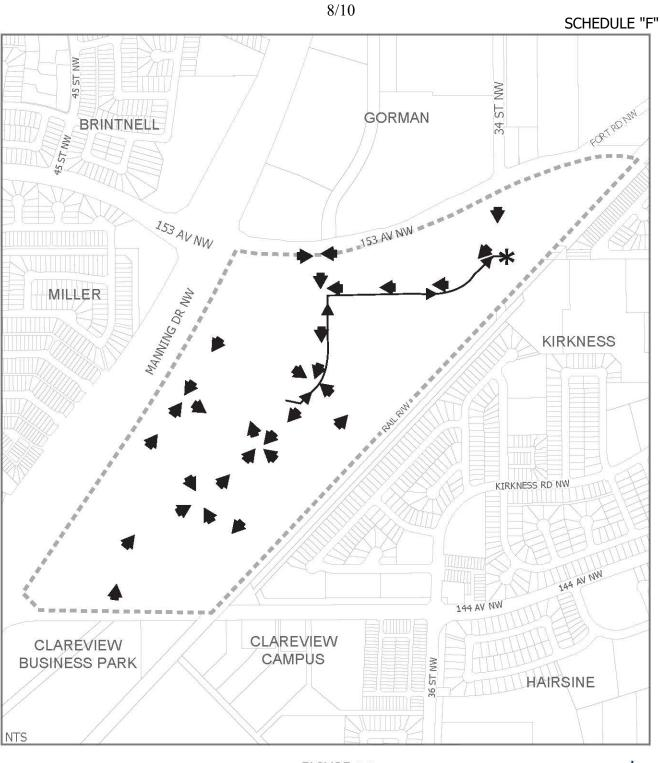


FIGURE 9.0 STORM SEWER



→ Storm Sewer Trunk

▼ Flow Direction

* Tie In Location

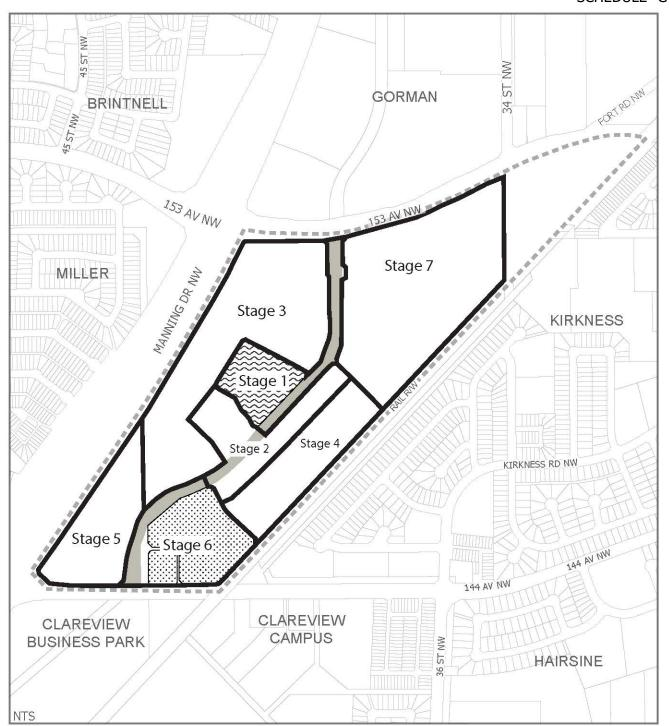
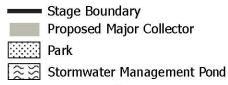


FIGURE 10.0 DEVELOPMENT STAGING





EBBERS NEIGHBOURHOOD AREA STRUCTURE PLAN LAND USE AND POPULATION STATISTICS BYLAW 20481

LAND USE	Area (ha)	% of GDA
Gross Area	48.20	
Gas ROW	0.50	
Arterial Roadway	1.38	
Gross Developable Area	46.32	100%
Municipal Reserve*	3.80	8.2%
Office Commercial	3.19	6.9%
Commercial	14.43	31.2%
Stormwater Management	2.40	5.2%
Circulation	5.90	12.7%
Total Non-Residential	29.72	64.16%
Net Residential Area (NRA)	16.60	35.84%

RESIDENTIAL LAND USE, UNIT COUNT AND POPULATION

Land Use	Area(ha)	Units/ha	Units	% of NRA	People/Unit	Population
Low Density Residential	12.14	25	304	73.1%	2.80	850
Medium Density Residential	4.46	90	401	26.9%	1.90	762
Total Residential	16.60		705	100.0%		1.612

SUSTAINABILITY MEASURES

Population Per Net Residential Hectare (p/nrha)	97.1
Dwelling Units Per Net Residential Hectare (du/nrha)	42
[Single/Semi-detached] / [Row Housing; Low-rise/Medium Density; Medium to High Rise] Units	43 % / 57%
Population (%) within 500m of Parkland	100%
Population (%) within 400m of Transit Service	100%
Population (%) within 600m of Commercial Service	100%

STUDENT GENERATION STATISTICS

Level	Public	Separate	
Elementary	66	33	
Junior High	33	16	
Senior High	33	16	
TOTAL	132	75	

^{*}Areas dedicated to Municipal Reserve to be confirmed by legal survey