Bylaw 20548

A Bylaw to amend Bylaw 15902, Being the Hays Ridge Neighbourhood Area Structure Plan

WHEREAS pursuant to the authority granted to it by the Municipal Government Act, on April 16, 2012, the Municipal Council of the City of Edmonton passed Bylaw 15902, being the Hays Ridge Neighbourhood Area Structure Plan; and

WHEREAS Council found it desirable to amend the Hays Ridge Neighbourhood Area Structure Plan through the passage of Bylaws 18568 and 19384; and

WHEREAS an application was received by Administration to amend the Hays Ridge Neighbourhood Area Structure Plan; and

WHEREAS Council considers it desirable to amend the Hays Ridge Neighbourhood Area Structure Plan;

NOW THEREFORE after due compliance with the relevant provisions of the Municipal Government Act RSA 2000, ch. M-26, as amended, the Municipal Council of the City of Edmonton duly as follows:

- 1. The Hays Ridge Neighbourhood Area Structure Plan is hereby amended by:
 - a. deleting the map "Figure 1 Location" and replacing it with the map "Figure 1 Location" attached hereto as Schedule "A", and forming part of this Bylaw;
 - b. deleting the map "Figure 2 Context" and replacing it with the map "Figure 2 Context" attached hereto as Schedule "B", and forming part of this Bylaw;
 - deleting the map "Figure 3 Land Ownership" and replacing it with the map
 "Figure 3 Land Ownership" attached hereto as Schedule "C", and forming part of
 this Bylaw;
 - d. deleting the map "Figure 4 Site Contours" and replacing with the map "Figure 4 Site Contours" attached hereto as Schedule "D", and forming part of this Bylaw;

- e. deleting the map "Figure 5 Site Features" and replacing with the map "Figure 5 Site Features" attached hereto as Schedule "E", and forming part of this Bylaw;
- f. deleting the map "Figure 6 Top of Bank" and replacing with the map "Figure 6- Top of Bank" attached hereto as Schedule "F", and forming part of this Bylaw;
- g. deleting the map "Figure 7 Ecological Network" and replacing with the map "Figure 7 - Ecological Network" attached hereto as Schedule "G", and forming part of this Bylaw;
- h. deleting the map "Figure 8 Environmental Site Assessment Area" and replacing with the map "Figure 8 Environmental Site Assessment Area" attached hereto as Schedule "H", and forming part of this Bylaw;
- i. deleting the map "Figure 9 Energy Resources" and replacing with the map "Figure 9 - Energy Resources" attached hereto as Schedule "I", and forming part of this Bylaw;
- j. deleting the map "Figure 10 Land Use Concept" and replacing with the map "Figure 10 - Land Use Concept" attached hereto as Schedule "J", and forming part of this Bylaw;
- k. deleting the map "Figure 11 Pedestrian Network and Shared Use Paths" and replacing with the map "Figure 11 Pedestrian Network and Shared Use Paths" attached hereto as Schedule "K", and forming part of this Bylaw;
- deleting the map "Figure 12 Parkland, Recreation Facilities and Schools" and replacing with the map "Figure 12 - Parkland, Recreation Facilities and Schools" attached hereto as Schedule "L", and forming part of this Bylaw;
- m. deleting the map "Figure 13 Transportation Network" and replacing with the map "Figure 13 Transportation Network" attached hereto as Schedule "M", and forming part of this Bylaw;
- n. deleting the map "Figure 14 Storm Servicing" and replacing with the map
 "Figure 14 Storm Servicing" attached hereto as Schedule "N", and forming
 part of this Bylaw;

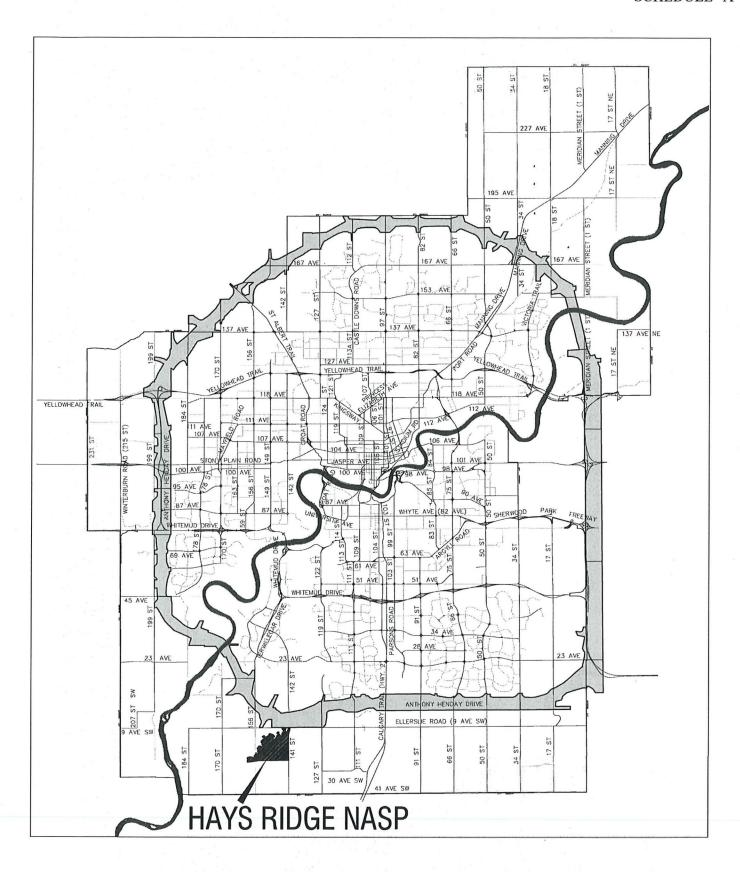
- o. deleting the map "Figure 15 Sanitary Servicing" and replacing with the map
 "Figure 15 Sanitary Servicing" attached hereto as Schedule "O", and forming
 part of this Bylaw;
- p. deleting the map "Figure 16 Water Servicing" and replacing with the map "Figure 16 Water Servicing" attached hereto as Schedule "P", and forming part of this Bylaw; and
- q. deleting the map "Figure 17 Phasing" and replacing with the map "Figure 17 Phasing" attached hereto as Schedule "Q", and forming part of this Bylaw.

READ a first time this	21st day of August	, A. D. 2023;
READ a second time this	21st day of August	, A. D. 2023;
READ a third time this	21st day of August	, A. D. 2023;
SIGNED and PASSED this	21st day of August	, A. D. 2023.

THE CITY OF EDMONTON

MAYOR

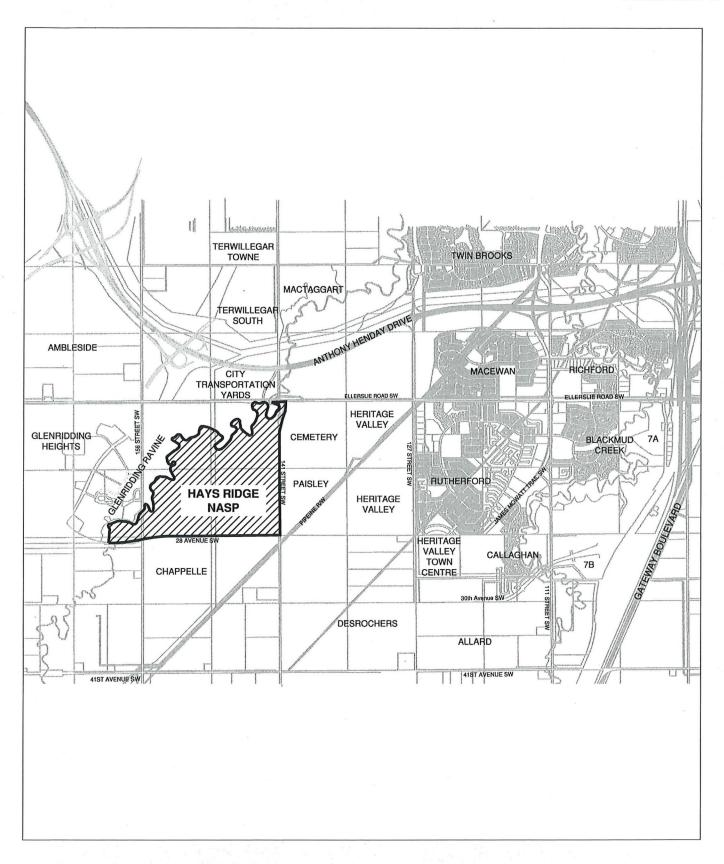
CITY CLERK



Neighbourhood Area Structure Plan

FIGURE 1 | LOCATION

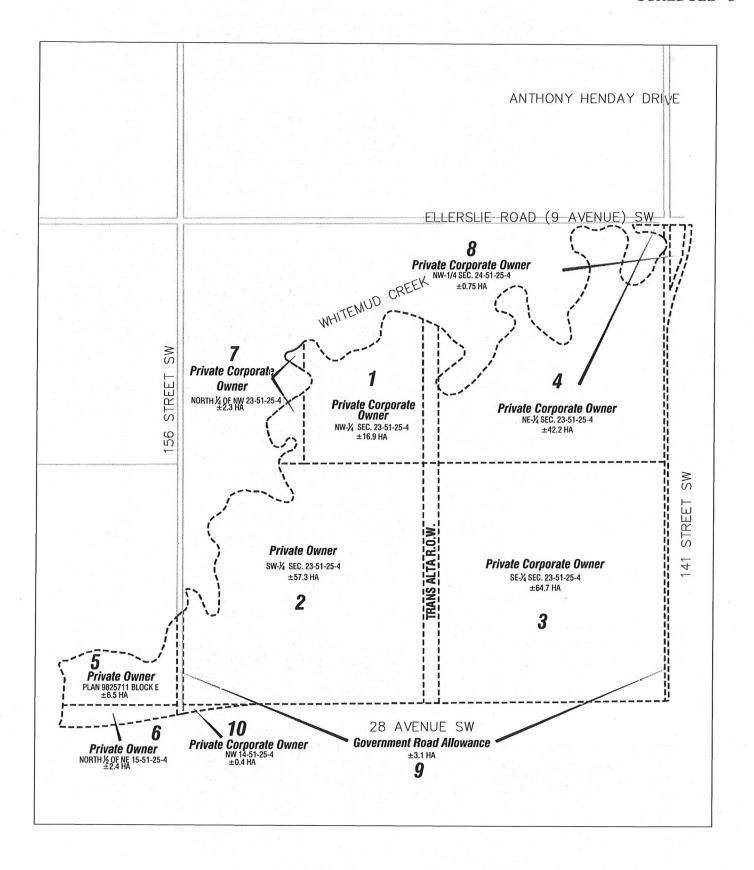




HAYS RIDGE

FIGURE 2 | CONTEXT

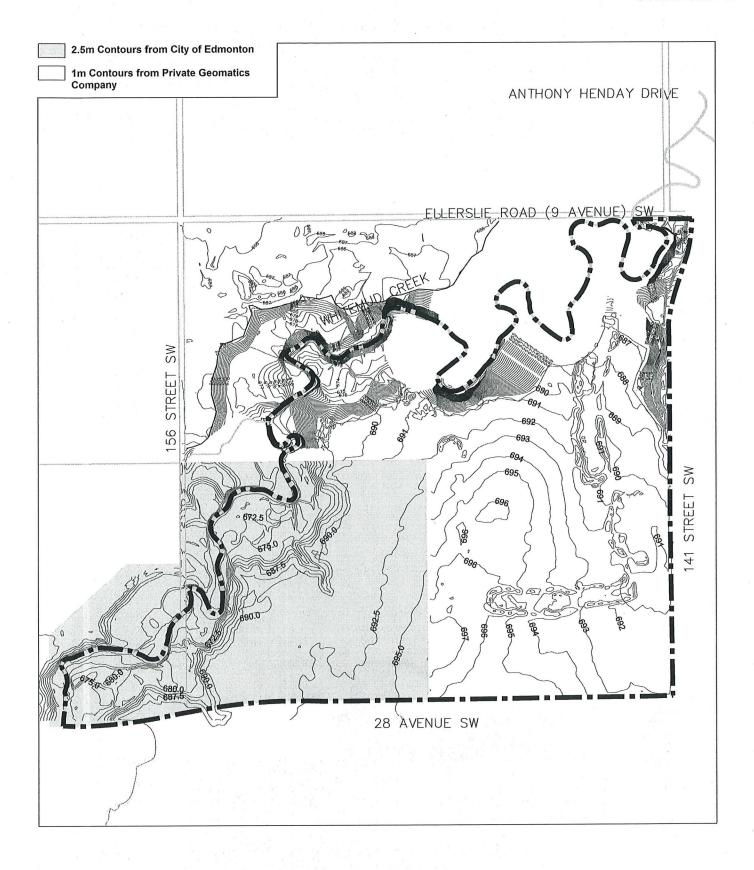




HAYS	RIDGE

FIGURE 3 | LAND OWNERSHIP






HAYS RID	G	Е
----------	---	---

FIGURE 4 | SITE CONTOURS

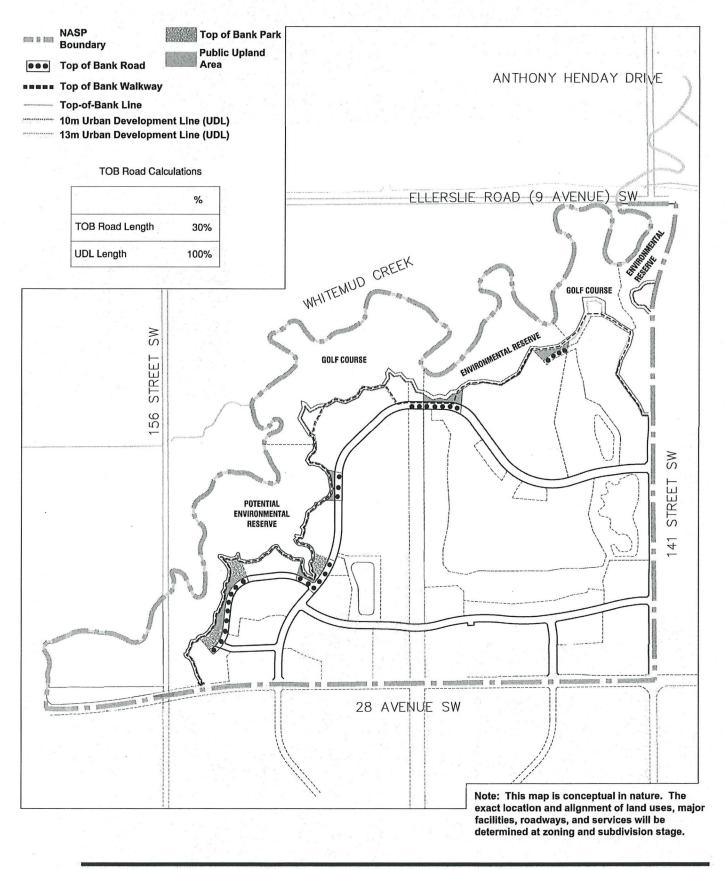




Neighbourhood Area Structure Plan

FIGURE 5 | SITE FEATURES






HAY	S RI	DGE
-----	------	-----

FIGURE 6 | TOP OF BANK





Neighbourhood Area Structure Plan

FIGURE 7 | ECOLOGICAL NETWORK







FIGURE 8

Neighbourhood Area Structure Plan

ENVIRONMENTAL SITE ASSESSMENT AREA



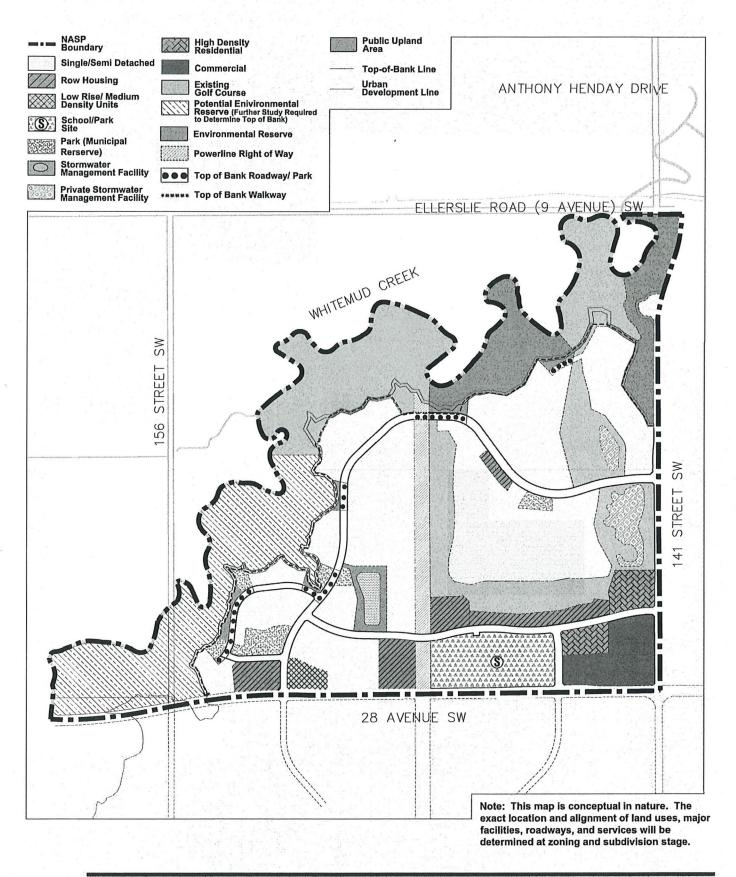


Neighbourhood Area Structure Plan

FIGURE 9

ENERGY RESOURCES

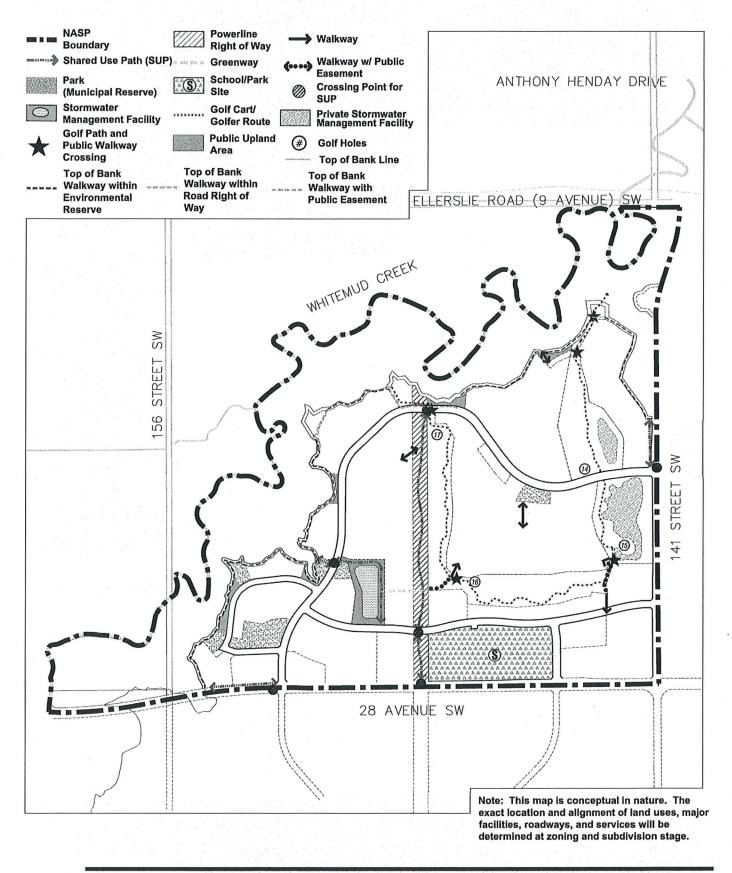




HAYS RIDGE	HA	YS	RID	GE
------------	----	----	-----	----

FIGURE 10 | LAND USE CONCEPT

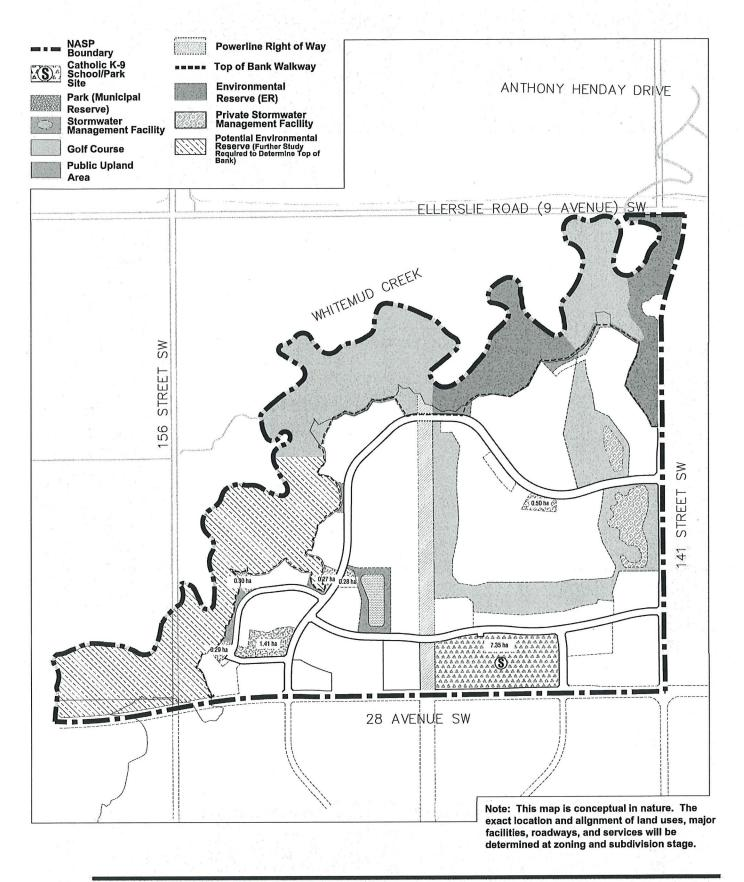




Neighbourhood Area Structure Plan

FIGURE 11 | PEDESTRIAN NETWORK AND SHARED USE PATHS

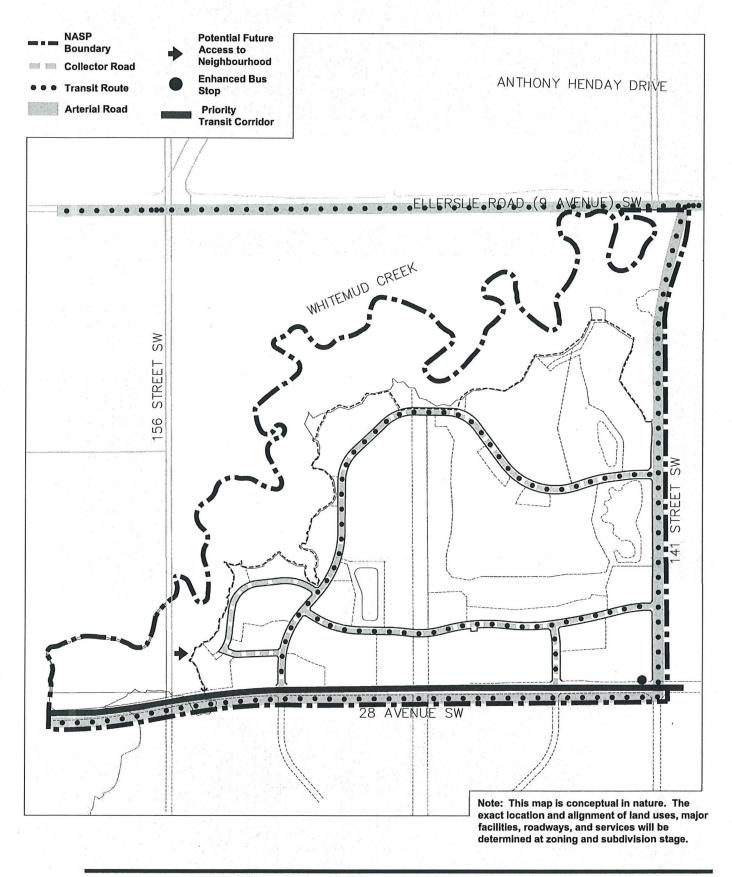




Neighbourhood Area Structure Plan

FIGURE 12 | PARKLAND, RECREATION FACILITIES AND SCHOOLS





Neighbourhood Area Structure Plan

FIGURE 13 | TRANSPORTATION NETWORK

 DATE:
 July 2023

 DESIGNED BY:
 GS

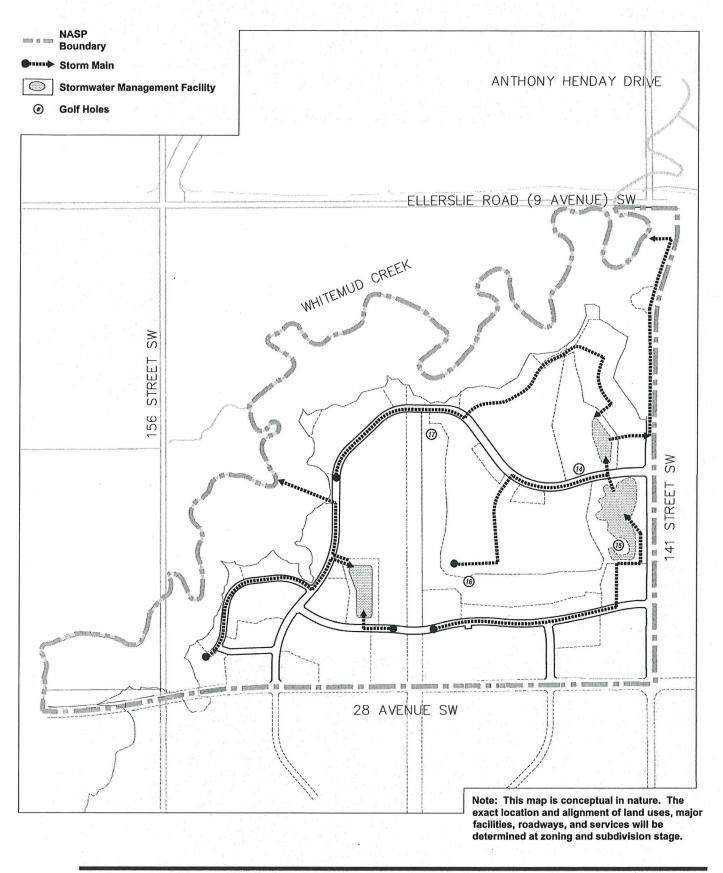
 DRAWN BY:
 GS

 CHECKED BY:
 SS

 SCALE:
 NTS

 JOB NUMBER:
 142225

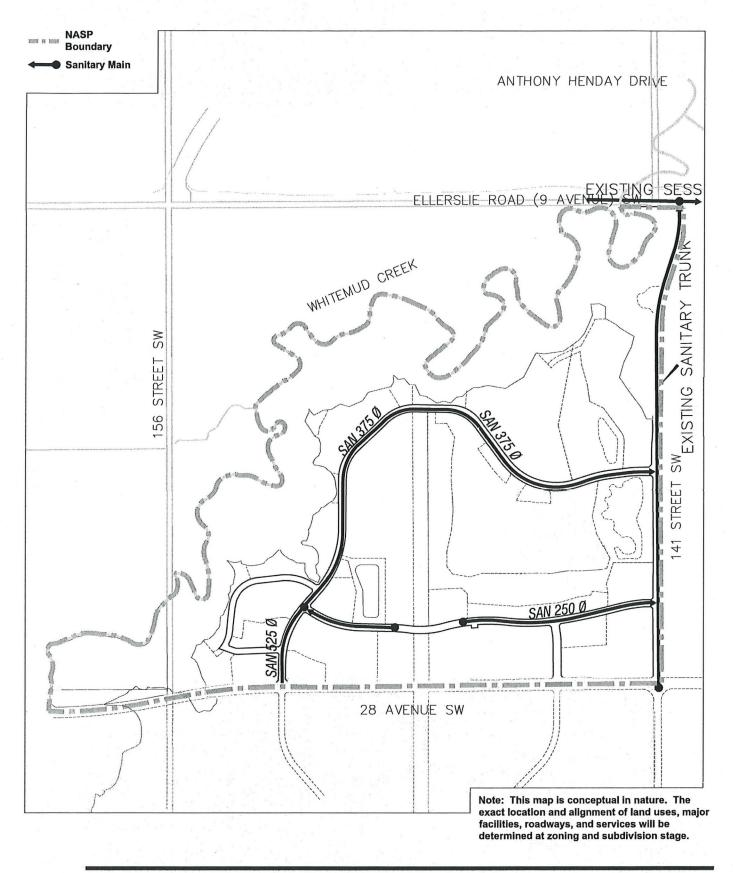




HAY	SR	DGE

FIGURE 14 | STORM SERVICING

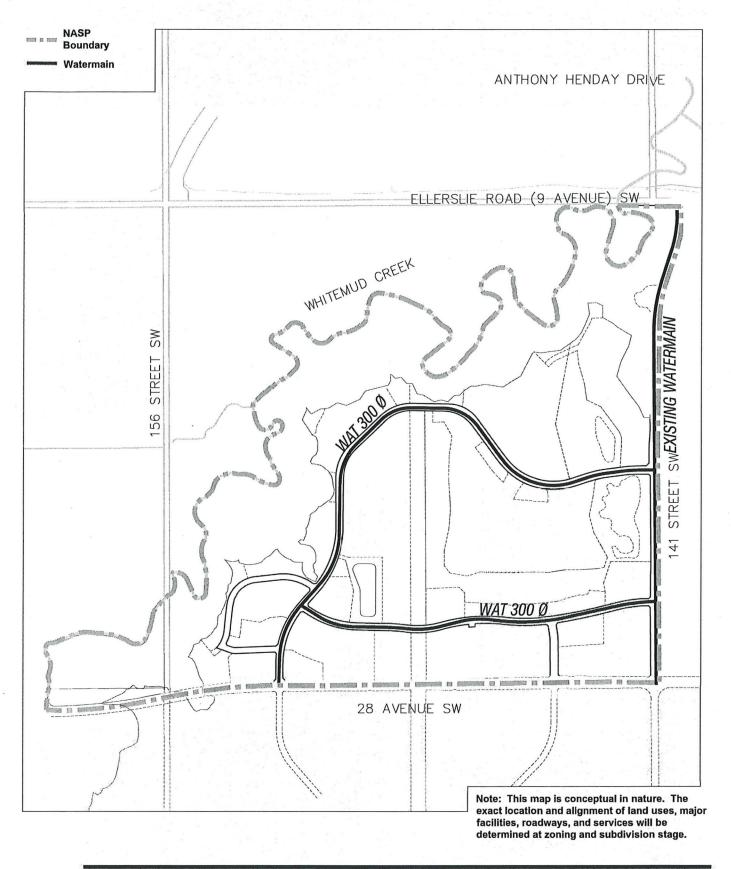




HAYS F	RIDGE
--------	-------

FIGURE 15 | SANITARY SERVICING





	HAYS	RI	D	GI	Ε
--	------	----	---	----	---

FIGURE 16 WATER SERVICING



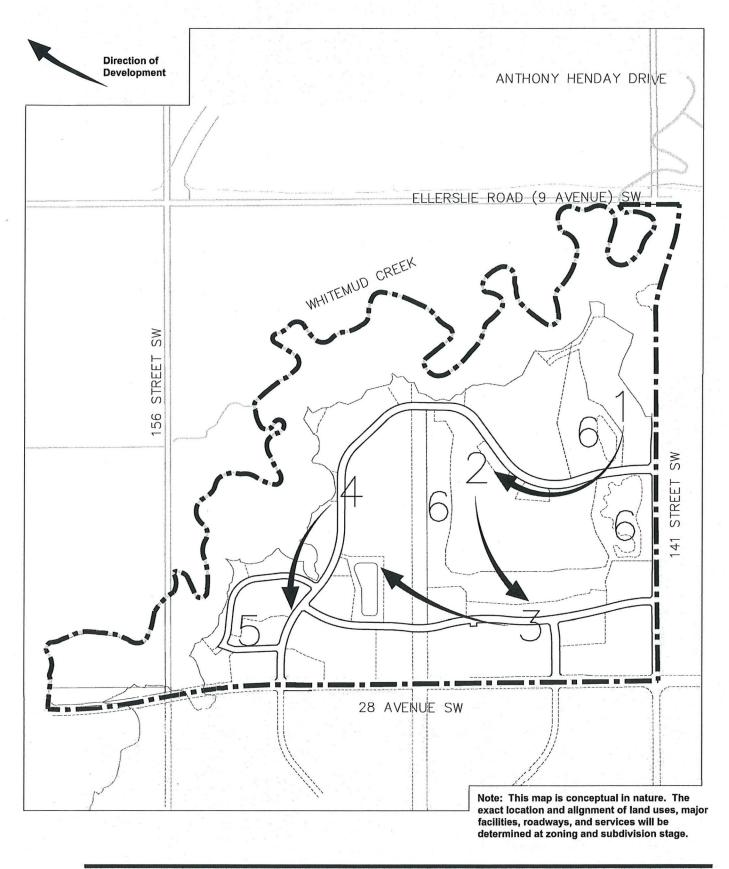


FIGURE 17 | PHASING

