

Urban Planning and Economy

North Saskatchewan River Valley Area Redevelopment Plan Bylaw 20996

December 9, 2024 Public Hearing

Kent Snyder Branch Manager Planning and Environment Services

River Valley Planning Context

- Growing population
- Evolving outdoor recreation needs
- Demand for events, commercial opportunities, facilities, and urban services
- Pressure on wildlife and ecosystems
- Evolving planning considerations and processes





The City Plan

"Maintain the North Saskatchewan River Valley and Ravine System's key role as an environmental protection area and for open space, cultural and recreational uses."


Breathe: Green Network Strategy

"The River Valley and Ravine System form the core of the green network, and provide important habitat for plants and animals, regional connectivity throughout the City and beyond, as well as cherished open spaces."



RENEWED RIVER VALLEY PLANNING FRAMEWORK

RIVER VALLEY ARP RIBBON OF GREEN



Statutory land use concept and policies



Long-term guidance for protection, access, and use

Renew and clarify planning processes and priorities

Recommit to environmental protection

Renew approach to environmental stewardship

Address gaps in programming and access

OUR VISION FOR THE NORTH SASKATCHEWAN RIVER VALLEY

The North Saskatchewan River Valley and Ravine System is a protected, connected, ecologically resilient landscape that honours our collective history and promotes healthy living through diverse opportunities for recreation, active transportation, learning, and gathering in the tranquility of nature.







ENGAGEMENT AND COMMUNICATION



INDIGENOUS ENGAGEMENT



533 WORKSHOP PARTICIPANTS



463 POP-UP ENGAGEMENT CONVERSATIONS



9705 SURVEY RESPONDENTS



River Valley Planning



443 INTERACTIVE MAP COMMENTS




39 MEETINGS WITH22 INDIGENOUS NATIONSAND ORGANIZATIONS



2 GROUP WORKSHOPS + SITE VISITS WITH INDIGENOUS NATIONS


River Valley ARP Renewal

- Updates the North
 Saskatchewan River Valley
 Area Redevelopment Plan,
 Bylaw 7188 (February 1985)
- Sets overall land use pattern for the River Valley and Ravine System
- Limits development for purposes other than open space
- Identifies high-level decision making framework for development proposals



Plan Objectives

- Ensure the environmental protection of the River
 Valley and Ravine System
- Provide public access for celebration and wellness



Plan Direction

- Provides direction to City Administration and City Council when evaluating development proposals
- Existing uses and development rights acknowledged
- New uses, other than those compatible with open space use, are discouraged or not supported outside of Rossdale and Cloverdale



River Valley Open Space

Lands that are part of the public open space network are designated as **River Valley Open Space** and planned in accordance with the Ribbon of Green Strategic Plan

Ribbon of Green Strategic Plan

RIVER VALLEY VISION + PRINCIPLES

LAND MANAGEMENT CLASSIFICATIONS



ECOLOGICAL GUIDANCE



PROGRAM GUIDANCE



onton

SYSTEM-WIDE POLICY

Decision-Making Framework: Technical Reporting Requirements

- Development on River
 Valley Open Space or
 Public Utility lands
- Rezoning applications for primary uses other than open space
- Plan boundary amendments
- Development permit applications

STRATEGIC ASSESSMENT

ENVIRONMENTAL ASSESSMENT

SITE-SPECIFIC TECHNICAL STUDIES AS APPROPRIATE

Decision-Making Framework: City Council Approval Requirements

- Intensive open space, intensive transportation, or intensive utility facilities
- Development with permanent environmental or community impacts that cannot be mitigated
- Plan boundary changes
- Rezoning applications







Thank you **Edmonton** Kent Snyder Branch Manager Planning and Environment Services