<u>Bylaw 21123</u> A Bylaw to amend Bylaw 15357, being the Maple Ridge Industrial Area Structure Plan

WHEREAS pursuant to the authority granted to it by the Municipal Government Act, on March 8, 2010, the Municipal Council of the City of Edmonton passed Bylaw 15357, being the Maple Ridge Industrial Area Structure Plan;

WHEREAS from time to time Council considers it desirable to amend the Maple Ridge Industrial Area Structure Plan through the passage of Bylaws 17536, 19530, 19808, and 20561;

WHEREAS an application was received by Administration to amend the Maple Ridge Industrial Area Structure Plan;

WHEREAS Council considers it desirable to amend the Maple Ridge Industrial Area Structure Plan; and

NOW THEREFORE after due compliance with the relevant provisions of the Municipal Government Act RSA 2000, ch. M-26, as amended, the Municipal Council of the City of Edmonton duly assembled enacts as follows:

1. That Bylaw 15357, the Maple Ridge Industrial Area Structure Plan, is hereby amended as follows:

 Add at the end of the last paragraph in 'Section 3.7 Natural Area Systems Policy C-531," as follows:

"An Environmental Impact Assessment was completed by Stantec titled Preliminary Environmental Impact Assessment for Fulton Creek Alteration (Revision 2), that addresses the alteration of Fulton Creek within the (Lot A, Block, Plan 0024504) that may become Environmental Reserve lands. A detailed design Environmental Impact Assessment must be submitted to the City at the time of submission to the Province for Water Act and Public Lands Act approval."

- b. Add at the end of the last paragraph in Section "5.2 Habitat Patches", as follows;
 - "An Environmental Impact Assessment was completed by Stantec titled Preliminary Environmental Impact Assessment for Fulton Creek Alteration (Revision 2), that addresses the alteration of Fulton Creek within the (Lot A, Block, Plan 0024504) that may become Environmental Reserve land subject to the approval of the Province."
- c. Add at the end of the first sentence in "Section 5.2.1 Fulton and Goldbar Creeks Policy, 5.2.1a," as follows;

"unless otherwise approved by the Province under the Water and Public Lands Act."

 Add a paragraph after Section 5.2.1 Fulton and Goldbar Creeks Policy, 5.2.1c," as follows;

"Policy 5.2.1d The landowner(s) of Lot A, Block plan 0024504 must submit the full detailed design Environmental Impact Assessment to the city when making applications to the Province relating to Water Act and Public Lands Act."

e. Add a paragraph after "Section 5.3.2, Policy 5.3.2a", as follows;

"Policy 5.3.2b The pocket park located on the south side of Roper Road, at the intersection with Fulton Creek, is planned to support workers in the area. Should there be limited demand from workers, some or all of this area may be surplussed for industrial uses."

f. Delete the first sentence of the third paragraph in "Section 6.5.3 Top of Bank Roadway and Multi-Use Trail' and replace with;

"Ravine trails have not been included in one other area within the Plan; along Goldbar Creek as the area is fully developed."

- g. delete the map entitled "Bylaw 19808 Maple Ridge Industrial Area Structure Plan" and replace it with the map entitled "Bylaw 21123 Amendment to Maple Ridge Industrial Area Structure Plan" attached hereto as Schedule "A" and deleting the "amendment area" indicator, and forming part of this bylaw;
- h. delete "Maple Ridge Industrial Area Structure Plan Land Use and Population Statistics Bylaw 19808" and replace with "Table 2 Maple Ridge Industrial Area Structure Plan Land Use and Population Statistics Bylaw 21123" attached hereto as Schedule "B" and forming part of this bylaw;

- i. delete "Figure 3 Existing Ecological Network" and replace it with "Figure 3 Existing Ecological Network", attached as Schedule "C" and forming part of this bylaw;
- j. delete "Figure 4 Development Concept" and replace it with "Figure 4 Development Concept", attached as Schedule "D" and forming part of this bylaw;
- k. delete "Figure 5 Proposed Ecological Network" and replace it with "Figure 5 Ecological Network", attached as Schedule "E" and forming part of this bylaw;
- delete "Figure 6 Open Space and Pedestrian Connections Plan" and replace it with "Figure 6 - Open Space and Pedestrian Connections Plan", attached hereto as Schedule "F" and forming part of this bylaw;
- m. delete "Figure 7 Transportation Plan" and replace it with "Figure 7 Transportation Plan", attached hereto as Schedule "G" and forming part of this bylaw;
- n. delete "Figure 8 Available Sanitary Servicing" and replace it with "Figure 8 Available Sanitary Servicing", attached hereto as Schedule "H" and forming part of this bylaw;
- o. delete "Figure 9 Ultimate Sanitary Servicing" and replace it with "Figure 9 Ultimate Sanitary Servicing", attached hereto as Schedule "I" and forming part of this bylaw;
- p. delete "Figure 10: Storm Water Servicing" and replace it with "Figure 10: Storm Water Servicing", attached as Schedule "J" and forming part of this bylaw;
- q. delete "Figure 11: Water Servicing" and replace it with "Figure 11: Water Servicing", attached as Schedule "K" and forming part of this bylaw; and

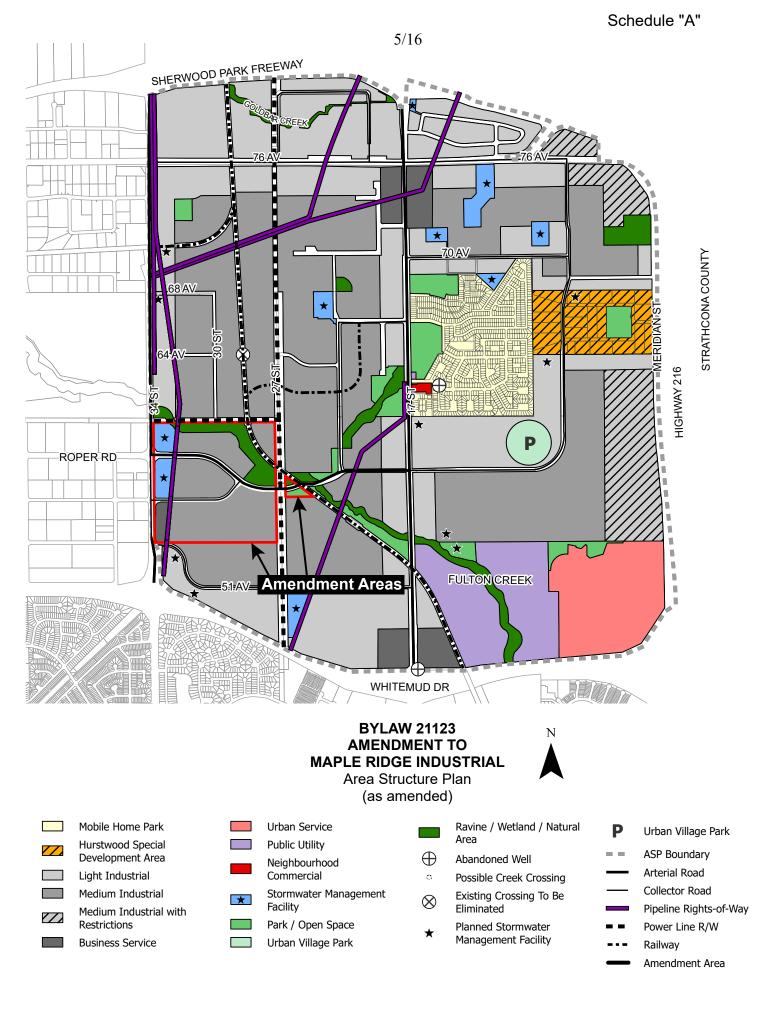
r. delete "Figure 12 - Staging Plan" and replace it with "Figure 12 - Staging Plan", attached as Schedule "L" and forming part of this bylaw.

READ a first time this READ a second time this READ a third time this SIGNED and PASSED this day of, A. D. 2025;day of, A. D. 2025;day of, A. D. 2025;day of, A. D. 2025.

THE CITY OF EDMONTON

MAYOR

CITY CLERK



Note: Location of collector roads and configuration of stormwater management facilities are subject to minor revisions during subdivision and rezoning of the neighbourhood and may not be developed exactly as illustrated.

SCHEDULE "B"

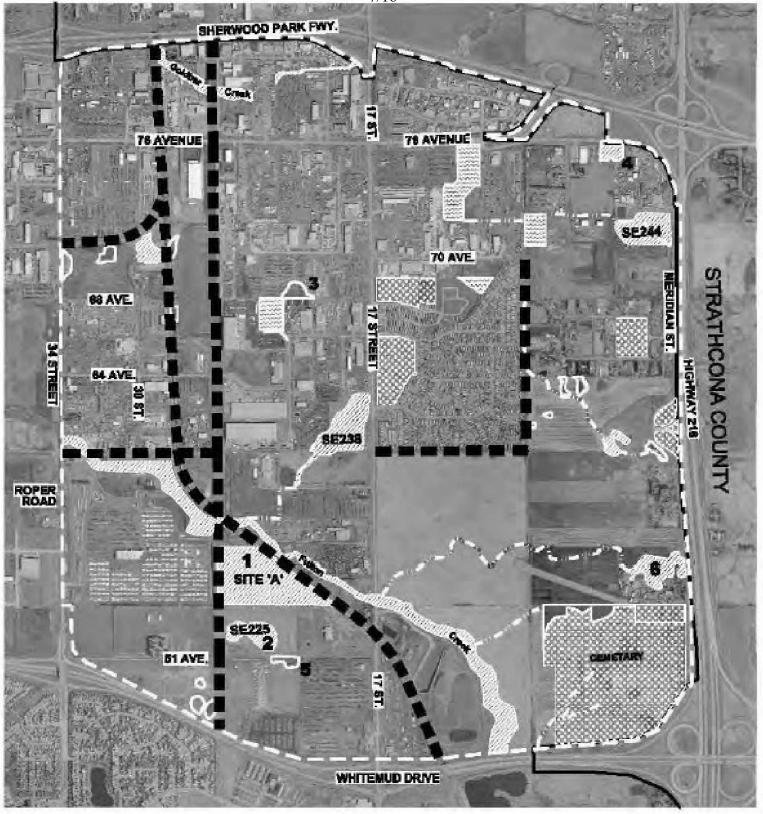
Table 2MAPLE RIDGE INDUSTRIAL AREA STRUCTUREPLAN LAND USE AND POPULATION STATISTICSBylaw 21123

	Area (ha)	% of GDA
Gross Area	1123.1		
Environmental Reserve	21.	.23	
Rail Line	16.	.1	
Powerline Right-of-Way	18.	.4	
Arterial Roadways	24.	.7	
Urban Services	45.	.6	
Gross Developable Area	997.	.07	
Parks	39.	.09	
Existing	24.5		
Proposed	14.59		
Roadways	57.	.06	
Public Utility	96.	.6	
Public Utility	29.2		
Storm Water Management Facilities	43.0		
Snow Dump	24.4		
Total	192.	.7	19.3%
Net Developable Area	804.	.3	80.7%
Maple Ridge Mobile Home Park	60.	.5	6.1%
Hurstwood Special Development Area	28.	.3	2.8%
Neighbourhood Commercial	0.	-	0.1%
Light Industrial	271.	.13	27.2%
Business Service	25.	.5	2.6%
Medium Industrial	363.	.82	36.5%
Medium Industrial with Restrictions	53.	.1	5.3%
Total	803.	.3	80.5%

Figure 3 Existing Ecological Network

7/16

SCHEDULE "C"



Legend



1 - 6

City of Edmonton Boundary

Existing Stormwater Facility

ASP Boundary

Site with Moderate Ecological Integrity



Habitat Patch



Natural Stepping Stone





SET.

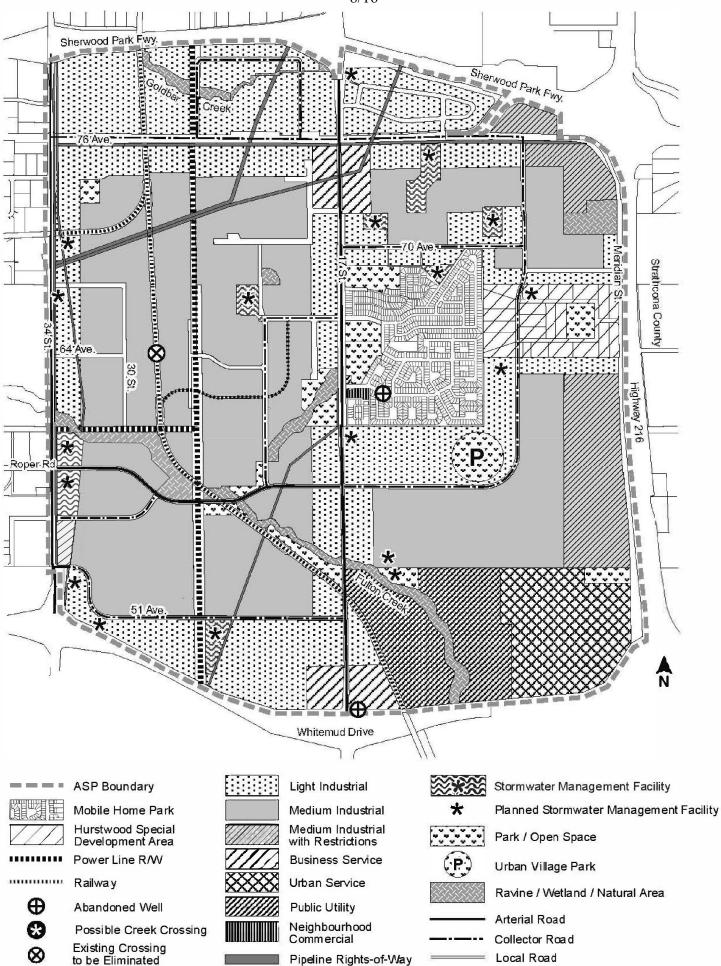
Ecological Corridor

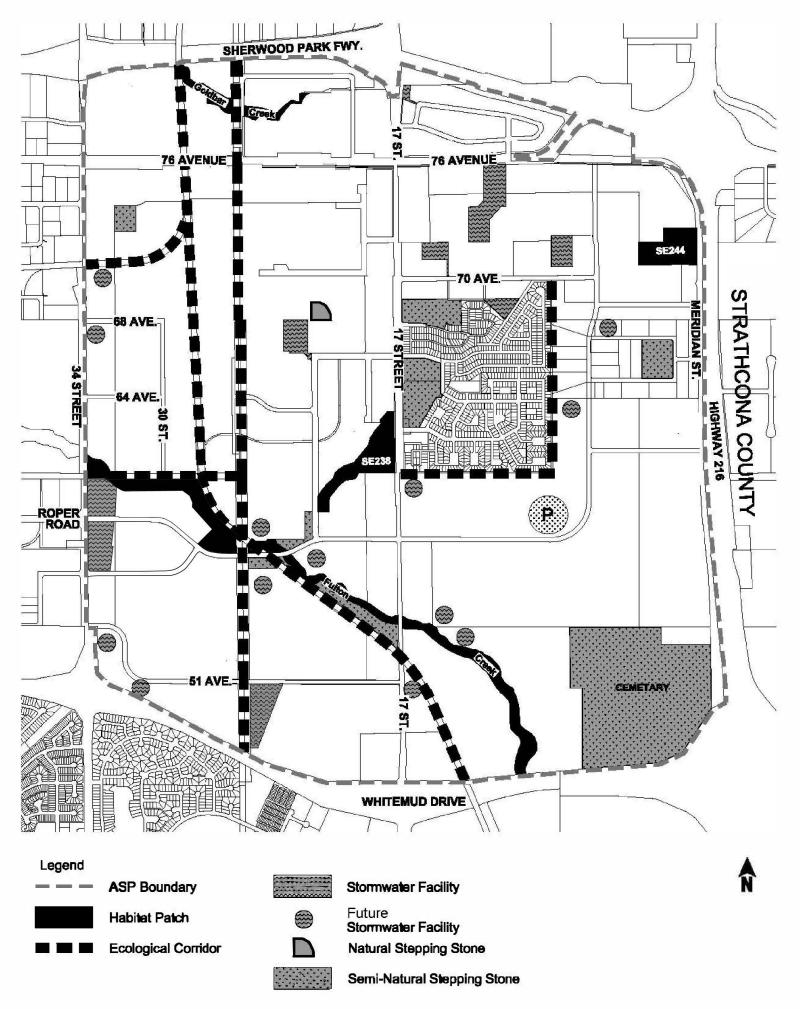
Epherneral Natural Drainage/ Drainage Ditch

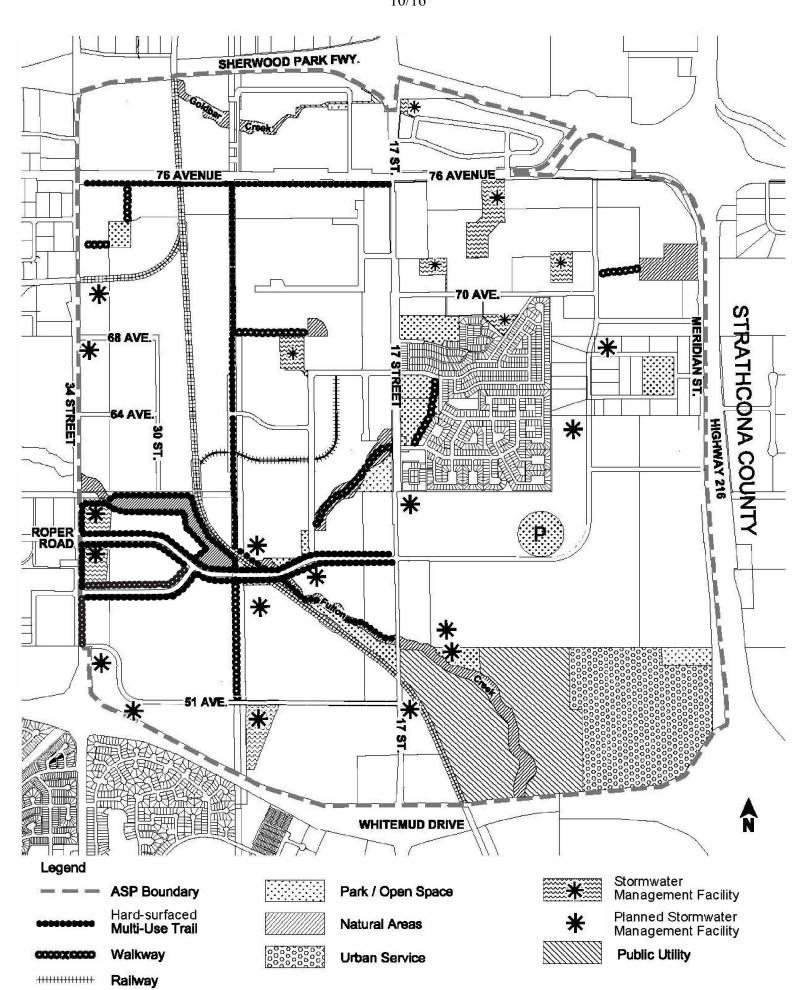
Semi-Natural Stepping Stone



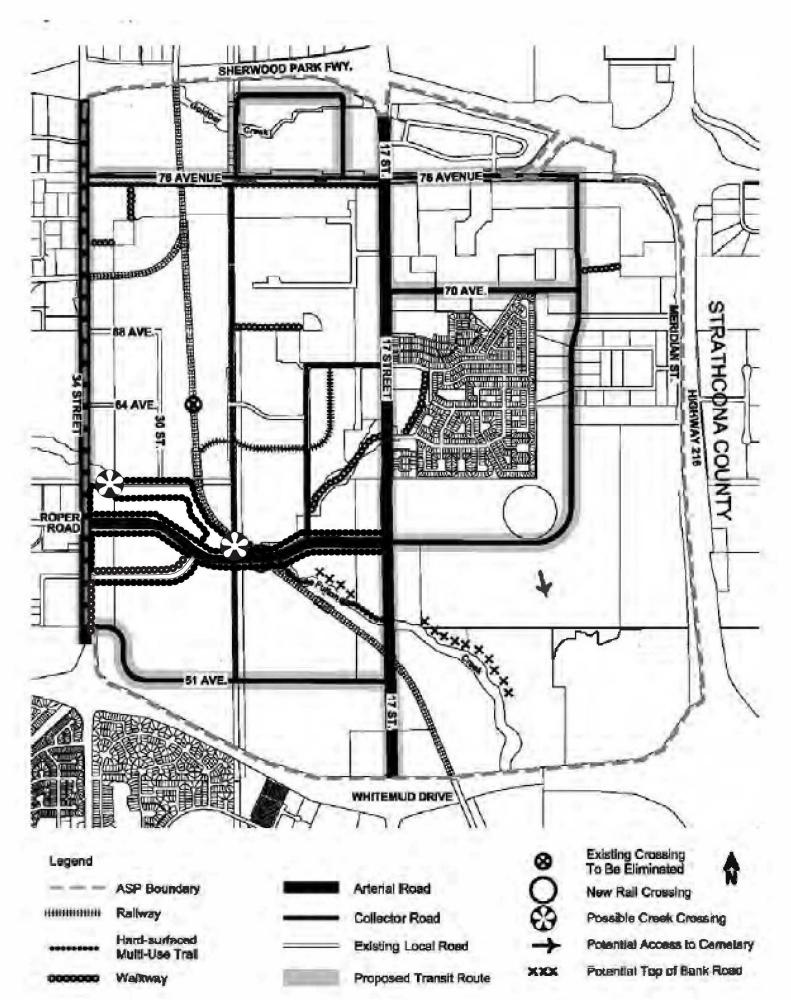
8/16



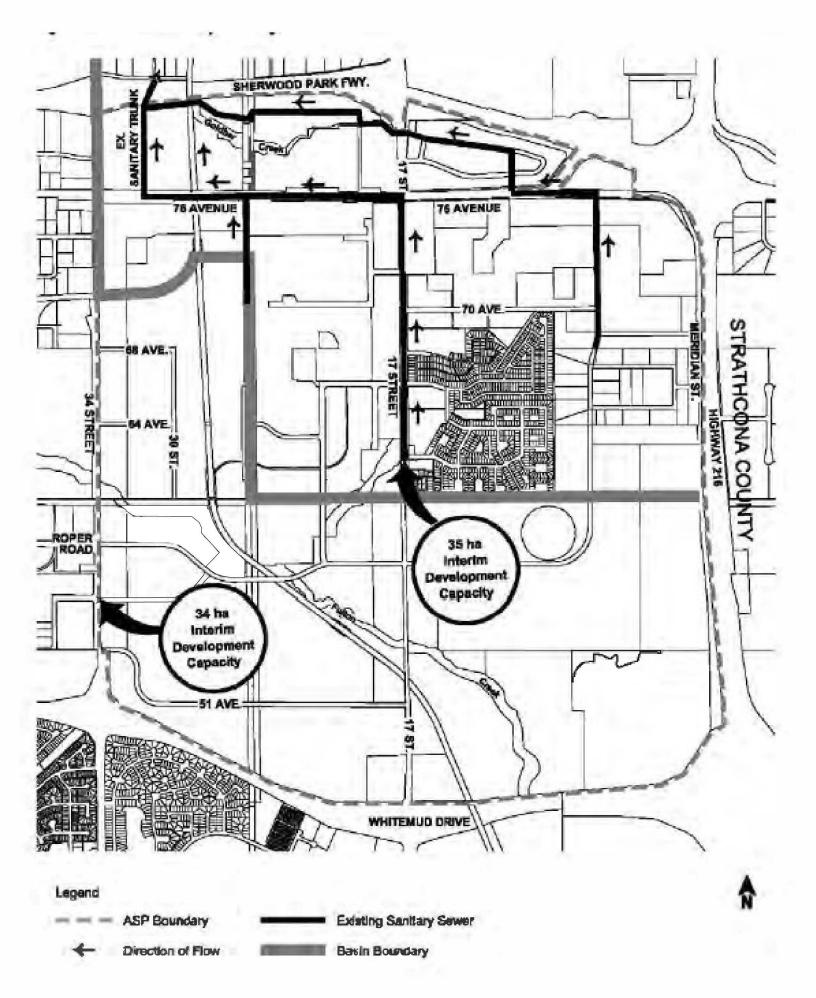


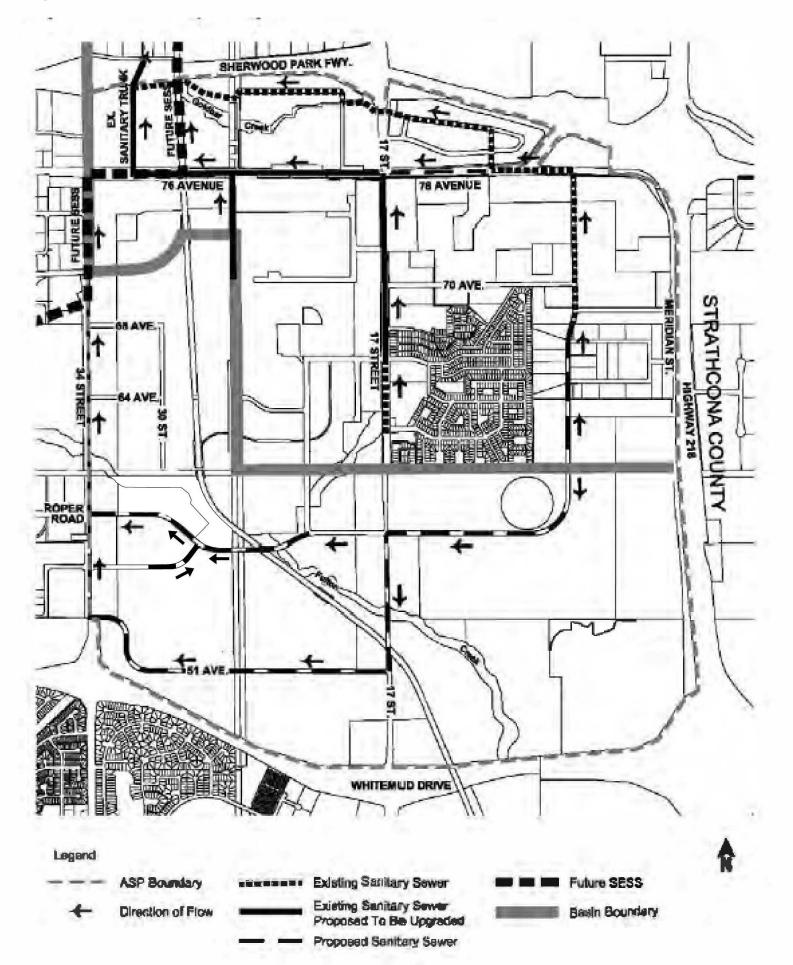


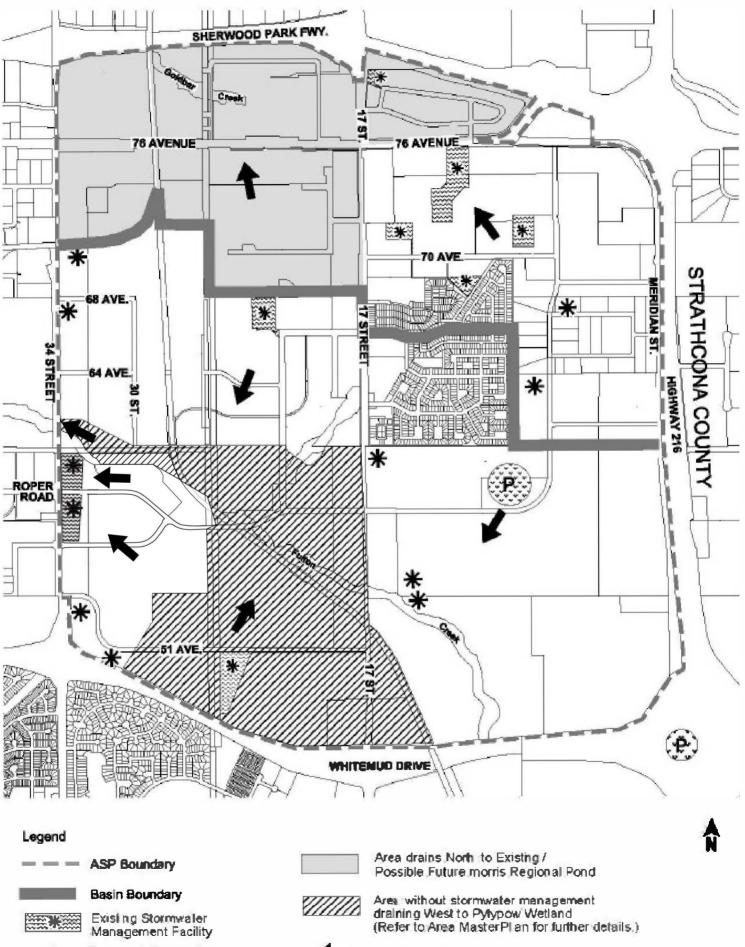
SCHEDULE "G"



SCHEDULE "H"







14/16

Propesed Stormwater Management Facility

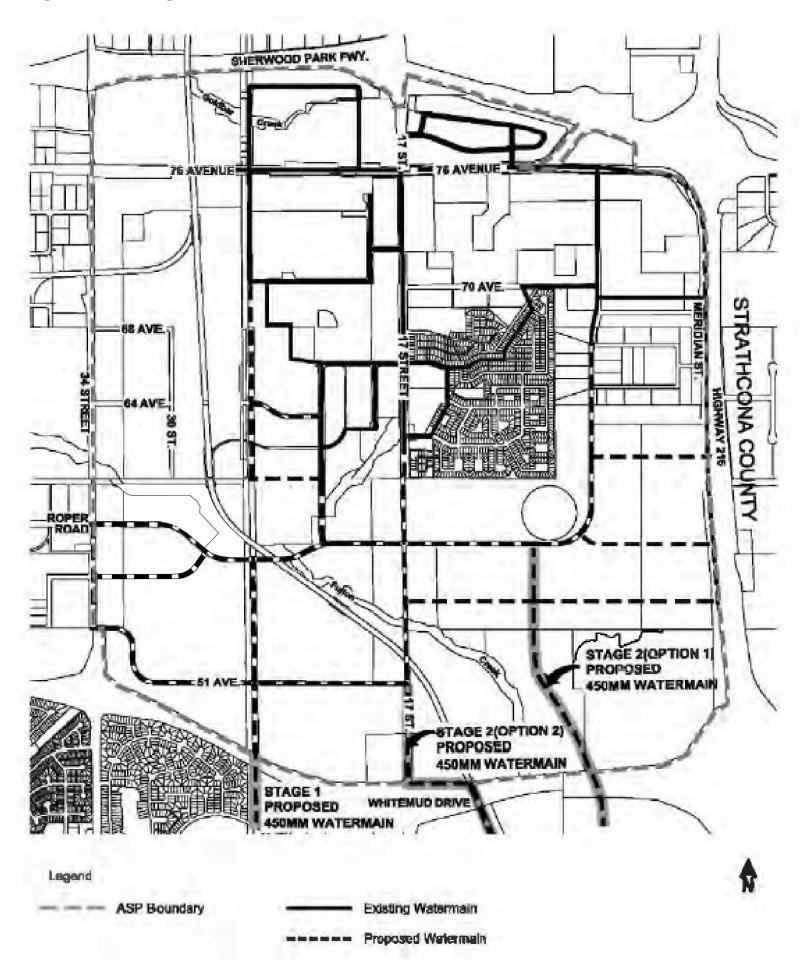
*

Figure 10 - Stormwater Servicing

Direction of Flow

SCHEDULE "K"





16/16

SCHEDULE "L"

