
142 Street Planning Study

118 Avenue to Yellowhead Trail

Transportation Committee June 5, 2014







Why are we here today?

• Seeking Council direction for the interpretation and application of Council policy to a roadway project



Project Purpose

• 142 Street (118 Ave - Yellowhead Tr.) is scheduled for road renewal in 2015.

Build

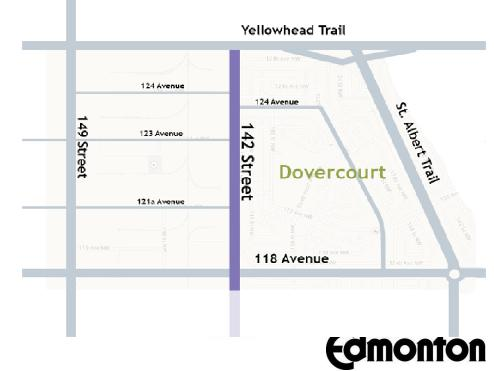
Operate

Design

- The planning study allows us to **test the Complete Streets Guidelines** on a road renewal project.
- The planning study **considers all methods of travel**:
 - Cars
 - Cycling
 - Walking
 - Transit
 - Trucks

CONCEP[®]

Strategy



Constraints





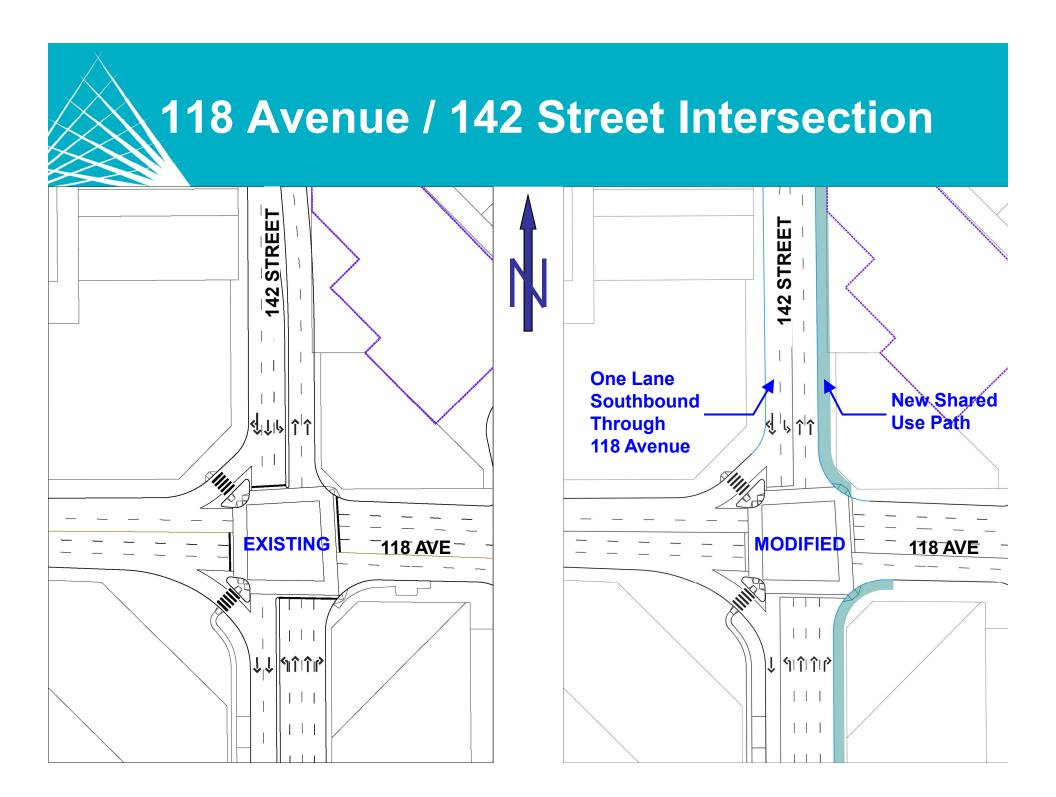
POWER POLES







- Concept 1
 - Remove 1 southbound lane (124 Ave to south of 118 Ave)
 - Construct full boulevard west sidewalk
 - Shared-use path (SUP) on east side
 - 118 Avenue intersection modifications for SUP
- Concept 2
 - 2 southbound lanes
 - West side transit connections only
 - Shared-use path (SUP) on east side
 - 118 Avenue intersection modifications for SUP





Lane Reductions

The traffic volumes along 142 Street are:

•12,000 vpd* (existing) 14,000 vpd (future)

Compared to other 4-lane roads within the City, the volumes are low:

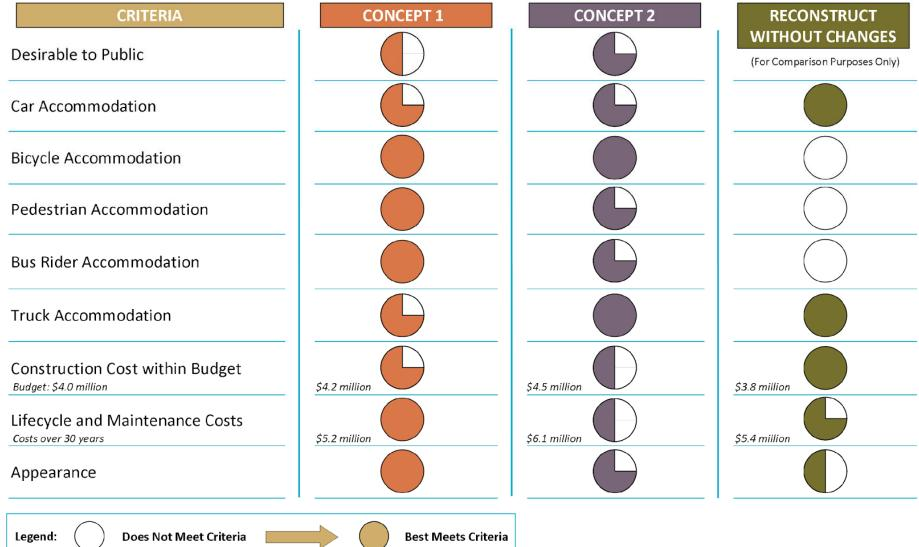
- •30,000 to 40,000 vpd St. Albert Tr
- •22,000 to 26,000 vpd 149 St
- •21,000 to 28,000 vpd 107 Ave



*vpd = vehicles per day



Option Comparison

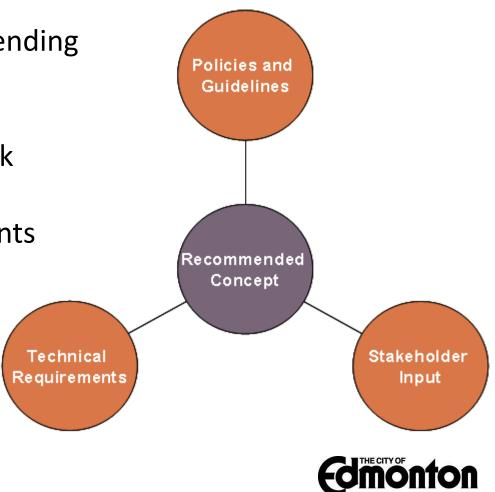




How We Choose a Concept

Administration is recommending a plan that balances:

- Stakeholder feedback
- Technical requirements
- City policies





Council Direction

- Seeking direction on removal of traffic lane to accommodate sidewalk and / or shared-use path.
- Seeking Committee approval of the 142 Street concept plan which provides a balance between stakeholder input and Council Policy.