


River Valley "Our Edmonton" A number 1
Attraction

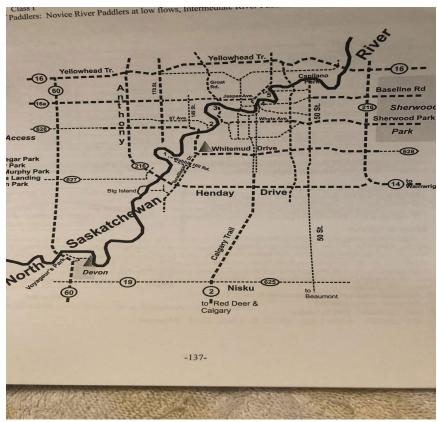
Projected ecosystems shifts in river valley





Today → 2050s





Edmonton Paddling Centre Association plans for Rundle Park Paddle Centre



City of Edmonton Flood Risk Mitigation Study



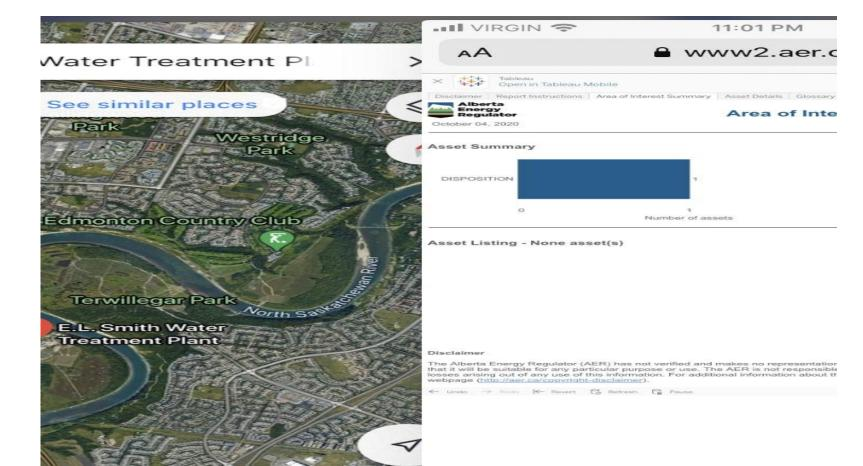


Development and feedback from local communities and groups and the river for life strategy.


City Wide flood mitigation Strategy

Why develop in the river valley?





ater Treatment Plant





The available land to industrial areas in Edmonton is more than 726 net hectares (1794 net acres) of vacant zoned industrial and ready for immediate development.



Local artist Richard Dixon with permission

We are a River city

All along the river are tell tale signs of flow path of the once a continental ice sheet. And the bison bones and wood pieces protrude as well as organic debris according to Edmonton Geological society to as far back as 8000 BP. Edmonton Beneath our Feet 1993 p. 116.

Acknowledgements

Alberta Conservation Association

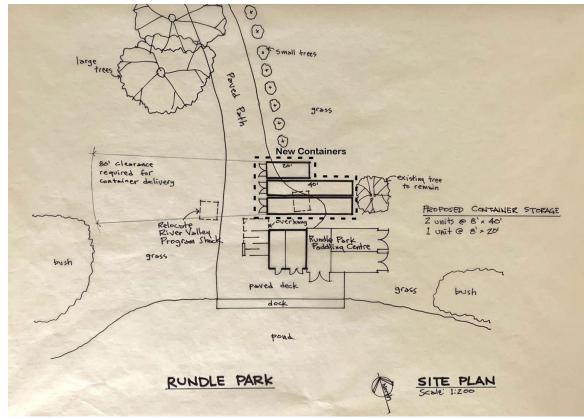
Ceyana Canoe club in Edmonton

City of Edmonton

City of Edmonton Archives

Keepers of the Water

North Saskatchewan River Keepers



Edmonton Paddle Centre Association plans for Buena Vista storage of boats

× River Valley Development Permit.xlsx

			To construct a temporary					
<u>Major</u>			Accessory Building (40'x12', a	13221 - BUENA	Plan		RIVER	
8 Developmen	Class A	Approved	maximum of 5 years) in a Public	VISTA ROAD	1223199	3382	VALLEY	River Valley
Permit			Park (EDMONTON VALLEY	NW	Blk 1 Lot 1		LAURIER	
			ZOO).					

City of Edmonton Development permit in 2020



EWB Storage site at Buena Vista Park





Capital Region Plan and Phase 2 projects River Valley Alliance

